

ROCKWALL CITY COUNCIL REGULAR MEETING Tuesday, January 17, 2023 - 5:00 PM City Hall Council Chambers - 385 Goliad St., Rockwall, TX 75087

I. Call Public Meeting to Order

II. Executive Session.

The City of Rockwall City Council will Recess into Executive Session to discuss the following matter as authorized by Chapter 551 of the Texas Government Code:

- Discussion regarding (re)appointments to city regulatory boards, commissions, and committees specifically the Rockwall Economic Development Corporation (REDC) - pursuant to Section 551.074 (Personnel Matters)
- **2.** Discussion regarding legal advice associated with The Shores on Lake Ray Hubbard homeowners association (HOA) regulations, pursuant to Section 551.071 (Consultation with Attorney).
- **3.** Discussion regarding legal advice associated with City of Heath v. North TX Municipal Water District, pursuant to Section 551.071 (Consultation with Attorney).

III. Adjourn Executive Session

IV. Reconvene Public Meeting (6:00 P.M.)

V. Invocation and Pledge of Allegiance - Councilmember Moeller

VI. Proclamations / Awards / Recognitions

- 1. Health for Humanity Yogathon Proclamation
- 2. Main Street Legacy Award Presentation

VII. Open Forum

This is a time for anyone to address the Council and public on any topic not already listed on the agenda or set for a public hearing. Per Council policy, public comments should be limited to three minutes out of respect for other citizens' time. If you have a topic that warrants longer time, please contact the City Secretary at kteague@rockwall.com to be placed on the Agenda during the "Appointment Items" portion of the meeting. This will allow your topic to be provided sufficient time for discussion and will permit proper notice to be given to the public. On topics raised during Open Forum, please know Council is not permitted to respond to your comments during the meeting since the topic has not been specifically listed on the agenda (the Texas Open Meetings Act requires that topics of discussion/deliberation be posted on an agenda not less than 72 hours in advance of the Council meeting). This, in part, is so that other citizens who may have the same concern may also be involved in the discussion.

VIII. Take any Action as a Result of Executive Session

IX. Consent Agenda

These agenda items are routine/administrative in nature, have previously been discussed at a prior City Council meeting, and/or they do not warrant Council deliberation. If you would like to discuss one of these items, please let the City Secretary know before the meeting starts so that you may speak during "Open Forum."

1. Consider approval of the minutes from the January 3, 2023 regular City Council meeting, and take any action necessary

X. Appointment Items

1. Appointment with Planning & Zoning Commission representative to discuss and answer any questions regarding planning-related cases on the agenda.

XI. Public Hearing Items

If you would like to speak regarding an item listed below, please turn in a (yellow) "Request to Address City Council" form to the City Secretary either before the meeting or as you approach the podium. The Mayor or Mayor Pro Tem will call upon you to come forth at the proper time. Please limit your comments to no more than three minutes.

- Z2022-056 Hold a public hearing to discuss and consider a request by Matthew Benedetto for the approval of an ordinance for a <u>Specific Use Permit (SUP</u>) for a <u>Detached Garage</u> on a three (3) acre parcel of land identified as Lot 19, Block A, Northgate Addition, City of Rockwall, Rockwall County, Texas, zoned Planned Development District 88 (PD-88) for Single-Family 1 (SF-1) District land uses, addressed as 835 Clem Road, and take any action necessary (1st Reading).
- 2. Z2022-057 Hold a public hearing to discuss and consider a request by Dub Douphrate of Douphrate and Associates, Inc. for the approval of an ordinance for a Zoning Change from an Agricultural (AG) District to a Planned Development (PD) District for General Retail (GR) District and Single-Family 1 (SF-1) District land uses on a 25.87-acre tract of land identified as parcel of land identified as Tract 14 of the D. Harr Survey, Abstract No. 102, City of Rockwall, Rockwall County, Texas, zoned Agricultural (AG) District, situated within the East SH-66 Overlay (E. SH-66 OV) District, generally located southside of SH-66 east of the intersection of SH-66 and Davis Drive, and take any action necessary (1st Reading).
- 3. Z2022-058 Hold a public hearing to discuss and consider a request by Asher Hamilton on behalf of RIV Properties, Alvin Moton Jr., James Moton, Terra Moton, Debra Heard, Beulah Robertson, Tony Moton, and Kathy Moton for the approval of an ordinance for a <u>PD Development Plan</u> for a 176-unit condominium building on a 3.59-acre tract of land identified as Lots 1 & 2, Block1; Lots 1, 2, 3, & 4, Block 2; Lots 1, 2, 3, & 4, Block 3; Lots 1, 2, 3, & 4, Block 5; Lots 1 & 2 and a portion of Lots 3 & 4, Block 6; Lots 2, 3, & 4, Block 7; Lots 1 & 2, Block 8; and Lots 1, 2, 3, & 4, Block 9, Moton Addition, City of Rockwall, Rockwall County, Texas, situated within the Hillside Mixed Use Subdistrict and the Horizon/Summer Lee Subdistrict of Planned Development District 32 (PD-32), generally located at the southwest corner of the intersection of Horizon Road and Summer Lee Drive, and take any action necessary (1st Reading).
- 4. Z2022-059 Hold a public hearing to discuss and consider a request by Dewayne Zinn of Cross Engineering Consultants, Inc. on behalf of Chad Dubose of JCDB Goliad Holdings, LLC for the approval of an ordinance for a Specific Use Permit (SUP) for a Restaurant with 2,000 SF or more with a Drive-Through (i.e. Smoothie King) on a 0.579-acre portion of a larger 2.542-acre parcel of land identified as Lot 1, Block A, Pecan Valley Retail Addition, City of Rockwall, Rockwall County, Texas, zoned Planned Development District 65 (PD-65) for General Retail (GR) District land uses, situated within the North SH-205 Overlay (N. SH-205 OV) District, located at the northwest corner of the intersection of Pecan Valley Drive and N. Goliad Street [SH-205], and take any action necessary (1st Reading).
- 5. Z2022-060 Hold a public hearing to discuss and consider approval of an ordinance for a <u>Text</u> <u>Amendment</u> to Article 04, Permissible Uses, of the Unified Development Code (UDC) [Ordinance No. 20-02] for the purpose of making changes to the Solar Collector Panels and Systems requirements for residential properties, and take any action necessary (1st Reading).

XII. Executive Session.

The City of Rockwall City Council will Recess into Executive Session to discuss the following matter as authorized by Chapter 551 of the Texas Government Code:

- Discussion regarding (re)appointments to city regulatory boards, commissions, and committees specifically the Rockwall Economic Development Corporation (REDC) - pursuant to Section 551.074 (Personnel Matters)
- **2.** Discussion regarding legal advice associated with The Shores on Lake Ray Hubbard homeowners association (HOA) regulations, pursuant to Section 551.071 (Consultation with Attorney).
- **3.** Discussion regarding legal advice associated with City of Heath v. North TX Municipal Water District, pursuant to Section 551.071 (Consultation with Attorney).

XIII. Reconvene Public Meeting & Take Any Action as Result of Executive Session

XIV. Adjournment

This facility is wheelchair accessible and accessible parking spaces are available. Request for accommodations or interpretive services must be made 48 hours prior to this meeting. Please contact the City Secretary's Office at (972) 771-7700 or FAX (972) 771-7727 for further information.

The City of Rockwall City Council reserves the right to adjourn into executive session at any time to discuss any of the matters listed on the agenda above, as authorized by Texas Government Code ¶ 551.071 (Consultation with Attorney) ¶ 551.072 (Deliberations about Real Property) ¶ 551.074 (Personnel Matters) and ¶ 551.087 (Economic Development)

I, Kristy Teague, City Secretary for the City of Rockwall, Texas, do hereby certify that this Agenda was posted at City Hall, in a place readily accessible to the general public at all times, on the 13th day of January, 2023 and remained so posted for at least 72 continuous hours preceding the scheduled time of said meeting.

Kristy Teague, City Secretary or Margaret Delaney, Asst. to the City Sect. Date Removed



Whereas, YOGA is an ancient Hindu practice for maintaining spiritual, mental and physical well-being and was developed thousands of years ago in the Indian subcontinent; and

Whereas, the Surya Namaskar (also known as "Sun Salutation") is a traditional Yoga practice combining a sequence of postures with breathing exercises; and

Whereas, Hindu Swayamsevak Sangh (HSS) is a non-profit, charitable organization that aims to preserve and pass on ancient Hindu heritage and cultural values to the next generation and raise awareness around the world; and

Whereas, HSS is organizing its annual Health for Humanity Yogathon with the goal of having over 10,000 individual participants practice the Sun Salutation to promote the spiritual, mental and physical well-being of all members of the community; and

Whereas, YOGA enthusiasts, YOGA Studios, local schools, and other organizations are participating in this event as a part of physical activity and/or spiritual training.

Now, Therefore, I, Kevin Fowler, Mayor of the City of Rockwall, Texas, do hereby proclaim Jan. 14-29, 2023 as

"Health for Humanity Yogathon Period"

in the City of Rockwall and encourage all citizens to become more aware of the enjoyment and many benefits of yoga.

In Witness Minereof, I hereunto set my hand and official seal this 17th day of January, 2023.

Kevin Fowler, Mayor

ROCKWALL CITY COUNCIL REGULAR MEETING Tuesday, January 03, 2023 - 6:00 PM City Hall Council Chambers - 385 Goliad St., Rockwall, TX 75087

I. CALL PUBLIC MEETING TO ORDER

Mayor Fowler called the meeting to order at 6:00 p.m. Present were Mayor Kevin Fowler, Mayor Pro Tem Trace Johannesen, and Councilmembers Clarence Jorif, Anna Campbell, Bennie Daniels, Mark Moeller and newly appointed Councilmember Dennis Lewis. Also present were City Manager Mary Smith and Assistant City Manager Joey Boyd.

II. INVOCATION AND PLEDGE OF ALLEGIANCE - COUNCILMEMBER DANIELS

Councilmember Daniels delivered the invocation and led the Pledge of Allegiance.

- III. PROCLAMATIONS / AWARDS / RECOGNITIONS
 - 1. Swearing in of Dennis Lewis, newly appointed City Council Member, Place 5

City Secretary Kristy Teague administered the Oath of Office to newly appointed city council member for Place 5, Dennis Lewis.

IV. OPEN FORUM

Mayor Fowler explained how Open Forum is conducted and asked if anyone would like to come forth and speak at this time. No one came forth to speak. So he closed Open Forum.

V. CONSENT AGENDA

- 1. Consider approval of the minutes from the December 19, 2022 regular City Council meeting, and take any action necessary
- 2. Z2022-051 Consider a request by Mariel Street on behalf of Cathy Strother for the approval of an ordinance for a <u>Zoning Change</u> from an Agricultural (AG) District to a Commercial (C) District for a two (2) acre parcel of land identified as Lot 1, Block A, Roadside Addition, City of Rockwall, Rockwall County, Texas, zoned Agricultural (AG) District and Commercial (C) District, situated within the SH-205 Overlay (SH-205 OV) District, addressed as 2410 S. Goliad Street [SH-205], and take any action necessary (2nd Reading).
- 3. Z2022-054 Consider a request by Scott Clements on behalf of Dana Moffatt for the approval of an ordinance for a <u>Specific Use Permit (SUP)</u> for Residential Infill in an Established Subdivision allowing the construction of a single-family home on a 0.1837-acre parcel of land identified as Lot 7, Block B, North Towne Addition, City of Rockwall, Rockwall County, Texas, zoned Single-Family 7 (SF-7) District, situated within the North SH-205 Overlay (N. SH-205 OV) District, addressed as 211 Jacob Crossing, and take any action necessary (2nd Reading).
- 4. Z2022-055 Consider a request by Dub Douphrate of Douphrate and Associates on behalf of Ryan Lewis and Scott Sutton of Crosspoint Community Church for the approval of an ordinance for a <u>Zoning Change</u> amending Planned Development District 87 (PD-87) [Ordinance No. 18-46] being a 16.26-acre tract of land identified as a Lot 1, Block 1, Indalloy Addition and Tract 31 of the R. Ballard Survey, Abstract No. 29, City of Rockwall, Rockwall County, Texas, zoned Planned Development District 87 (PD-87) for Single-Family 10 (SF-10) District, General Retail (GR) District and Light Industrial (LI) District land uses, located on the southside of E. Washington Street east of the intersection of Park Place Boulevard and E. Washington Street, and take any action necessary (2nd Reading).

- 5. P2022-058 Consider a request by Robert Howman of Glenn Engineering Corp. on behalf of William Salee of the Rockwall Independent School District (RISD) for the approval of a *Final Plat* for Lots 1 & 2, Block A, Rockwall ISD Addition being a 76.068-acre tract of land identified as Tracts 14-01 & 14-11 of the J. M. Glass Survey, Abstract No. 88, City of Rockwall, Rockwall County, Texas, zoned Planned Development District 94 (PD-94) for limited Neighborhood Services (NS) District land uses, generally located at the northwest corner of the intersection of FM-1141 and E. Quail Run Road, and take any action necessary.
- 6. P2022-059 Consider a request by Robert Howman of Glenn Engineering Corp. on behalf of William Salee of the Rockwall Independent School District (RISD) for the approval of a <u>Replat</u> for Lots 2 & 3, Block A, Rockwall CCA Addition being a 173.00-acre tract of land identified as Tract 7-1 of the W. H. Baird Survey, Abstract No. 25 and Lot 1, Block A, Rockwall CCA Addition, City of Rockwall, Rockwall County, Texas, zoned Planned Development District 95 (PD-95) for limited Neighborhood Services (NS) District land uses, situated within the SH-205 By-Pass Overlay (SH-205 BY-OV) District, addressed as 2301 John King Boulevard, and take any action necessary.
- 7. P2022-060 Consider a request by Daniel Stewart of DEC on behalf of Randall Noe for the approval of a <u>Replat</u> for Lots 4 & 5, Block B, Town Place Marriott Addition being a 4.333-acre parcel of land identified as Lot 3, Block B, Town Place Marriott Addition, City of Rockwall, Rockwall County, Texas, zoned Commercial (C) District, situated within the IH-30 Overlay (IH-30 OV) District, located at the northeast corner of the intersection of the IH-30 Frontage Road and Greencrest Boulevard, and take any action necessary.

Councilmember Daniels moved to approve the entire Consent Agenda (#s 1, 2, 3, 4, 5, 6, and 7). Councilmember Campbell seconded the motion. Mayor Fowler indicated that Councilmember Lewis will be recusing himself from voting on these items since he was not previously here. The ordinance captions were read as follows:

CITY OF ROCKWALL ORDINANCE NO. <u>23-01</u>

AN ORDINANCE OF THE CITY COUNCIL OF THE CITY OF ROCKWALL, TEXAS, AMENDING THE UNIFIED DEVELOPMENT CODE [ORDINANCE NO. 20-02] OF THE CITY OF ROCKWALL, AS HERETOFORE AMENDED, SO AS TO APPROVE A CHANGE IN ZONING FROM AN AGRICULTURAL (AG) DISTRICT TO A COMMERCIAL (C) DISTRICT FOR A 2.00-ACRE PARCEL OF LAND IDENTIFIED AS LOT 1, BLOCK A, ROADSIDE ADDITION, CITY OF ROCKWALL, ROCKWALL COUNTY, TEXAS, AND BEING MORE SPECIFICALLY DESCRIBED IN *EXHIBIT 'A'* AND FURTHER DEPICTED IN *EXHIBIT 'B'* OF THIS ORDINANCE; PROVIDING FOR SPECIAL CONDITIONS; PROVIDING FOR A PENALTY OF FINE NOT TO EXCEED THE SUM OF TWO THOUSAND DOLLARS (\$2,000.00) FOR EACH OFFENSE; PROVIDING FOR A SEVERABILITY CLAUSE; PROVIDING FOR A REPEALER CLAUSE; PROVIDING FOR AN EFFECTIVE DATE.

CITY OF ROCKWALL ORDINANCE NO. <u>23-02</u> SPECIFIC USE PERMIT NO. <u>S-291</u>

AN ORDINANCE OF THE CITY COUNCIL OF THE CITY OF ROCKWALL, TEXAS, AMENDING THE UNIFIED DEVELOPMENT CODE (UDC) [ORDINANCE NO. 20-02] OF THE CITY OF ROCKWALL, ROCKWALL COUNTY, TEXAS, AS PREVIOUSLY AMENDED, SO AS TO GRANT A SPECIFIC USE PERMIT (SUP) FOR *RESIDENTIAL INFILL IN AN ESTABLISHED SUBDIVISION* TO ALLOW THE CONSTRUCTION OF A SINGLE-FAMILY HOME ON A 0.1837-ACRE PARCEL OF LAND, IDENTIFIED AS LOT 7, BLOCK B, NORTH TOWN ADDITION, CITY OF ROCKWALL, ROCKWALL COUNTY, TEXAS; AND MORE SPECIFICALLY DESCRIBED AND DEPICTED IN *EXHIBIT 'A'* OF THIS ORDINANCE; PROVIDING FOR SPECIAL CONDITIONS; PROVIDING FOR A PENALTY OF FINE NOT TO EXCEED THE SUM OF TWO THOUSAND DOLLARS (\$2,000.00) FOR EACH OFFENSE; PROVIDING FOR A SEVERABILITY CLAUSE; PROVIDING FOR A REPEALER CLAUSE; PROVIDING FOR AN EFFECTIVE DATE.

CITY OF ROCKWALL

ORDINANCE NO. 23-03

AN ORDINANCE OF THE CITY COUNCIL OF THE CITY OF ROCKWALL, TEXAS, AMENDING PLANNED DEVELOPMENT DISTRICT 87 (PD-87) [ORDINANCE NO. 18-46] AND THE UNIFIED DEVELOPMENT CODE [ORDINANCE NO. 20-02] OF THE CITY OF ROCKWALL, AS HERETOFORE AMENDED, SO AS TO AMEND THE PLANNED DEVELOPMENT CONCEPT PLAN AND DEVELOPMENT STANDARDS APPROVED WITH ORDINANCE NO. 18-46, BEING A 16.26-ACRE TRACT OF LAND IDENTIFIED AS LOT 1, BLOCK 1, INDALLOY ADDITION AND TRACT 31 OF THE R. BALLARD SURVEY, ABSTRACT NO. 29, CITY OF ROCKWALL, ROCKWALL COUNTY, TEXAS AND MORE FULLY DESCRIBED HEREIN BY EXHIBIT 'A' AND DEPICTED HEREIN BY EXHIBIT 'B'; PROVIDING FOR SPECIAL CONDITIONS; PROVIDING FOR A PENALTY OF FINE NOT TO EXCEED THE SUM OF TWO THOUSAND DOLLARS (\$2,000.00) FOR EACH OFFENSE; PROVIDING FOR A SEVERABILITY CLAUSE; PROVIDING FOR A REPEALER CLAUSE; PROVIDING FOR AN EFFECTIVE DATE.

The motion to approve passed by a vote of 6 ayes with 1 abstention (Lewis).

VI. ACTION ITEMS

1. Discuss and consider appointments to the city's Main Street Advisory Board, and take any action necessary.

Moeller moved to appoint Grant English to the Main St. Advisory Board to replace Jennifer Hoffman and appoint Steven Colon to replace Jeremy Standifer (terms of both new board members will run thru January of 2025). Councilmember Jorif seconded the motion, which passed by a vote of 7 ayes to 0 nays.

- VII. CITY MANAGER'S REPORT, DEPARTMENTAL REPORTS AND RELATED DISCUSSIONS PERTAINING TO CURRENT CITY ACTIVITIES, UPCOMING MEETINGS, FUTURE LEGISLATIVE ACTIVITIES, AND OTHER RELATED MATTERS.
 - 1. Building Inspections Department Monthly Report November 2022
 - 2. Fire Department Monthly Report November 2022
 - 3. Parks & Rec Department Monthly Report November 2022
 - 4. Police Department Monthly Report November 2022
 - 5. Sales Tax Historical Comparison
 - 6. Water Consumption Historical Statistics

City Manager Mary Smith indicated that reports have been provided to Council in the meeting's informational meeting packet. No questions were asked, no discussion took place, and no action was taken related to these reports.

VIII. ADJOURNMENT

Mayor Fowler adjourned the meeting at 6:08 p.m.

PASSED AND APPROVED BY THE CITY COUNCIL OF THE CITY OF ROCKWALL, TEXAS ON THIS <u>17th</u> DAY

OF <u>JANUARY, 2023</u>.

KEVIN FOWLER, MAYOR

ATTEST:

KRISTY TEAGUE, CITY SECRETARY



MEMORANDUM

TO: Mary Smith, City Manager

CC: Honorable Mayor and City Council

FROM: Ryan Miller, Director of Planning and Zoning

DATE: January 17, 2023

SUBJECT: Z2022-056; SPECIFIC USE PERMIT AT 835 CLEM ROAD

Attachments Case Memo **Development Application** Location Map HOA Notification Map **Neighborhood Notification Email Property Owner Notification Map** Property Owner Notification List **Public Notice Property Owner Notifications** Site Plan **Building Elevations** Floor Plan HOA Letter **Applicant's Photo Draft Ordinance**

Summary/Background Information

Hold a public hearing to discuss and consider a request by Matthew Benedetto for the approval of an **ordinance** for a *Specific Use Permit (SUP)* for a *Detached Garage* on a three (3) acre parcel of land identified as Lot 19, Block A, Northgate Addition, City of Rockwall, Rockwall County, Texas, zoned Planned Development District 88 (PD-88) for Single-Family 1 (SF-1) District land uses, addressed as 835 Clem Road, and take any action necessary **(1st Reading)**.

Action Needed

The City Council is being asked to approve, approve with conditions or deny the proposed Specific Use Permit (SUP).



CITY OF ROCKWALL CITY COUNCIL CASE MEMO

PLANNING AND ZONING DEPARTMENT

385 S. GOLIAD STREET • ROCKWALL, TX 75087 PHONE: (972) 771-7745 • EMAIL: PLANNING@ROCKWALL.COM

TO:	Mayor and City Council
DATE:	January 17, 2022
APPLICANT:	Matthew Benedetto
CASE NUMBER:	Z2022-056; Specific Use Permit at 835 Clem Road

SUMMARY

Hold a public hearing to discuss and consider a request by Matthew Benedetto for the approval of a Specific Use Permit (SUP) for a Detached Garage on a three (3) acre parcel of land identified as Lot 19, Block A, Northgate Addition, City of Rockwall, Rockwall County, Texas, zoned Planned Development District 88 (PD-88) for Single-Family 1 (SF-1) District land uses, addressed as 835 Clem Road, and take any action necessary.

BACKGROUND

The subject property was annexed on December 1, 2008 by Ordinance No. 08-66 [Case No. A2008-002]. At the time of annexation, the subject property was zoned Agricultural (AG) District. On July 1, 2019, City Council approved a zoning change through Ordinance No. 19-26 [Case No. Z2019-012] changing the zoning of the subject property from an Agriculture (AG) District to Planned Development 88 (PD-88) District for Single-Family 1 (SF-1) District land uses. According to Rockwall County Appraisal District, currently a 5,094 SF single-family home is situated on the property, which was built in 2021.

PURPOSE

The applicant is requesting the approval of a Specific Use Permit (SUP) for the purpose of constructing a 2,247 SF detached garage on the subject property. The proposed detached garage exceeds the maximum allowable square footage for a detached garage.

ADJACENT LAND USES AND ACCESS

The subject property is generally located at 835 Clem Road. The land uses adjacent to the subject property are as follows:

- <u>North</u>: Directly north of the subject property is the Mustang Acres Addition which was established on February 28, 1967, consists of 6 residential lots zoned Single-Family 1, Single Family Estate 4 (SFE-4), and Single-Family Estate 1.5 (SFE-1.5). Beyond this are several large parcels of land developed with single family homes.
- <u>South</u>: Directly south of the subject property are the remaining lots in the Northgate Subdivision, followed by the corporate limits of the City of Rockwall. Beyond this are several large lots developed with single-family homes that are situated within unincorporated area.
- *East*: Directly east of the subject property are the remaining lots in the Northgate Subdivision, followed by the corporate limits of the City of Rockwall. Beyond this is N. Stodghill Road, which is classified as a TXDOT 4D (*i.e. Texas Department of Transportation, four [4] lane, divided roadway*) on the City's Master Thoroughfare Plan contained in the OURHometown Vision 2040 Comprehensive Plan.
- <u>West</u>: Directly west of the subject property are the remaining lots in the Northgate Subdivision, followed by a 19.06-acre tract of land (*i.e. part of Tract 24, W.M. Dalton Addition, Abstract No. 72*), zoned Agriculture (AG) District and developed with a single-family home and several agriculture accessory buildings.

CONFORMANCE WITH THE CITY'S CODES

According to the *Permissible Use Charts* contained in Article 04, *Permissible Uses*, of the Unified Development Code (UDC), a *Detached Garage Exceeding 625 SF* requires a Specific Use Permit (SUP) in a Single-Family 1 (SF-1) District. In addition to these requirements, a *Detached Garage* is subject to the dimensional requirements contained in Subsection 07.04, *Accessory Structure Development Standards*, of Article 05, *District Development Standards*. A summary of these standards compared to the applicant's proposed *Detached Garage* is as follows:

TABLE 1: COMPLIANCE WITH THE REQUIREMENTS OF THE UDC

ORDINANCE PROVISIONS	REQUIREMENTS	CONFORMANCE TO THE STANDARDS
NUMBER OF ACCESSORY STRUCTURES	A maximum of <u>2</u> detached accessory structures are permitted in a Single-Family 1 (SF-1) District.	1 Proposed; IN CONFORMANCE
MAXIMUM SIZE OR SQUARE FOOTAGE	The structure shall not exceed 625 SF	2,247 SF; DISCRETIONARY APPROVAL NEEDED THROUGH SUP PROCESS
MINIMUM REAR YARD SETBACK	10-Feet	~50-Feet; IN CONFORMANCE
SIDE YARD SETBACK	6-Feet	~67-Feet; IN CONFORMANCE
DISTRANCE BEETWEEN BUILDINGS	10-Feet	~100-Feet; IN CONFORMANCE
MAXIMUM BUILDING HEIGHT	Accessory structures are permitted a maximum of <u>15-Feet</u> ;	~18-Feet; DISCRETIONARY APPROVAL NEEDED THROUGH SUP PROCESS

STAFF ANALYSIS

In this case, the applicant has stated that the accessory structure is primarily intended to be used as a shop and storage area. Based on *Table 1* above, the proposed structure does appear to meet all of the requirements for a *Detached Garage* with the exception of the maximum building height and maximum square footage; however, the proposed *Detached Garage* matches the aesthetics of the primary structure with regard to building materials and roof pitch. This creates a cohesive appearance between the proposed detached garage and the primary structure. With this being said, the Specific Use Permit (SUP) allows the Planning and Zoning Commission and City Council the ability review the context of a request and grants them the discretion to approve or deny the request on a *case-by-case* basis.

This property is located in a new subdivision which has very few homes built within it. At the time there are no accessory buildings within said subdivision; however, there are several properties north of the subdivision with multiple accessory buildings situated on them. In the block bounded by Clem Road, Stodghill Road (*i.e. FM-3549*), FM-1141, and North Country Lane, staff has identified 35 accessory buildings on 22 properties with the average size of these structures being ~842 SF. The largest of these structures is around 3,345 SF (*i.e. 379 N Country Lane [101-acres]*). The majority of these lots are at least one (1) acre in size and have an average of 7.50-acres. In addition, most of the accessory buildings are being used for storage of agricultural equipment. These factors may warrant consideration in this case. After reviewing the location of the proposed structure, it does *not* appear to have a negative effect on any adjacent property, which are primarily large estate lots of at least one (1) acre in size. With this being said, this request does require a Specific Use Permit (SUP), granting the City Council discretion pending a recommendation from the Planning and Zoning Commission.

NOTIFICATIONS

On December 14, 2022, staff mailed 52 notices to property owners and occupants within 500-feet of the subject property. Staff also notified the Northgate Homeowner's Association (HOA), which is the only Homeowner's Associations (HOAs) or Neighborhood Organizations within 1,500 feet of the subject property. Additionally, staff posted a sign on the subject property, and advertised the public hearings in the Rockwall Herald Banner as required by the Unified Development Code (UDC). At the time this report was written, staff has received five (5) notices from property owners of four (4) properties in favor of the applicant's request.

CONDITIONS OF APPROVAL

If City Council chooses to approve of the applicant's request for a <u>Specific Use Permit (SUP)</u> for a Detached Garage, then staff would propose the following conditions of approval:

(1) The applicant shall be responsible for maintaining compliance with the operational conditions contained in the <u>Specific Use</u> <u>Permit (SUP)</u> ordinance and which are detailed as follows:

- (a) The development of a Detached Garage on the Subject Property shall generally conform to the Site Plan as depicted in Exhibit 'B' of this ordinance.
- (b) The construction of a Detached Garage on the Subject Property shall generally conform to the Building Elevations depicted in Exhibit 'C' of this ordinance.
- (c) The Detached Garage shall not exceed a maximum size of 2,250 SF.
- (d) The Detached Garage shall include a paved driveway to the structure.
- (e) The maximum height of the Detached Garage shall not exceed a total height of 18-feet as measured to midpoint of the pitched roof.
- (f) The Detached Garage shall not be sold or conveyed separately from the single-family home without meeting the requirements of the zoning district and subdivision ordinance.
- (2) Any construction resulting from the approval of this <u>Specific Use Permit (SUP)</u> shall conform to the requirements set forth by the Unified Development Code (UDC), the International Building Code (IBC), the Rockwall Municipal Code of Ordinances, city adopted engineering and fire codes and with all other applicable regulatory requirements administered and/or enforced by the state and federal government.

PLANNING AND ZONING COMMISSION

On January 10, 2023, the Planning and Zoning Commission approved a motion to recommend approval of the <u>Specific Use</u> <u>Permit (SUP)</u> by a vote of 6-0, with Commissioner Hustings absent.

	DEVELOPMEN City of Rockwall Planning and Zoning 385 S. Goliad Street Rockwall, Texas 75087	Department		NOTE: THE CITY UNTIL SIGNED BE DIRECTOR CITY ENGIN	& ZONING CASE APPLICATION IS THE PLANNING LOW. OF PLANNING: IEER:	NOT CONSIDE DIRECTOR ANI	D CITY ENGIN	TED BY THE IEER HAVE
PLATTING APPLICAT MASTER PLAT (\$ 1 PRELIMINARY PLA FINAL PLAT (\$ 300. REPLAT (\$ 300.00 AMENDING OR MI PLAT REINSTATE SITE PLAN APPLICA SITE PLAN (\$ 250.0	00.00 + \$15.00 ACRE) ¹ \T (\$200.00 + \$15.00 ACRE) ¹ .00 + \$20.00 ACRE) ¹ + \$20.00 ACRE) ¹ NOR PLAT (\$150.00) MENT REQUEST (\$100.00) TION FEES:		ZONING ZONII SPEC PD D OTHER TREE VARIA NOTES: N DETER PER ACRE	APPLICATION NG CHANGE CIFIC USE PE EVELOPMEN APPLICATION E REMOVAL (ANCE REQUI MINING THE FEE AMOUNT. FOR R	DN FEES: (\$200.00 + \$15 RMIT (\$200.00 T PLANS (\$200 N FEES:	00 ACRE) 1 + \$15.00 ACRI .00 + \$15.00 A XCEPTIONS (EXACT ACREAGE THAN ONE ACRE, I APPLICATION FEI	E) ^{1 & 2} 2 4 CCRE) ¹ (\$100.00) ² WHEN MULTIPI ROUND UP TO O E FOR ANY RE	LYING BY THE DNE (1) ACRE. QUEST THAT
PROPERTY INFOR	MATION [PLEASE PRINT]		ang				and a second second	
ADDRESS	835 Clem	Rel Roi	hwall	7:	5087			
SUBDIVISION	NorthGate	Rochwall			LOT	19	BLOCK	A
GENERAL LOCATION	North Ros							
ZONING, SITE PLA	AN AND PLATTING INFO	RMATION [PLEASE	PRINT]					
CURRENT ZONING	Res		CURRE	NT USE	Res			
PROPOSED ZONING	Res		PROPOS	ED USE				
ACREAGE	3	LOTS [CURRENT]		1	LOTS (F	ROPOSED]	(
REGARD TO ITS AF	P <u>LATS</u> : BY CHECKING THIS BOX Y PROVAL PROCESS, AND FAILURE NIAL OF YOUR CASE.	OU ACKNOWLEDGE TH TO ADDRESS ANY OF S	AT DUE TO TI TAFF'S COMM	HE PASSAGE ENTS BY THE	OF <u>HB3167</u> THE DATE PROVIDE	CITY NO LON D ON THE DEV	GER HAS FL ELOPMENT (Exibility with Calendar will
OWNER/APPLICA	NT/AGENT INFORMATIC	N [PLEASE PRINT/CHE	CK THE PRIM	ARY CONTACT	ORIGINAL SIGN	ATURES ARE I	REQUIRED]	
OWNER	Matthew Benee	litte	🗖 APPL	ICANT				
CONTACT PERSON			CONTACT PE	RSON				
ADDRESS	835 Clem	Rel	ADI	DRESS		-		
					So	ime		
CITY, STATE & ZIP	Rochwell Tx		CITY, STATE	E & ZIP				
PHONE	214-454 - 80	33	_	PHONE				
E-MAIL				E-MAIL				
NOTARY VERIFIC BEFORE ME, THE UNDERS STATED THE INFORMATIC	ATION [REQUIRED] SIGNED AUTHORITY, ON THIS DAY F IN ON THIS APPLICATION TO BE TR	PERSONALLY APPEARED	Matthe FOLLOWING:	ew Ber	redetto	[OWNER]	THE UNDEF	rsigned, who
S 2450 INFORMATION CONTAINED	AM THE OWNER FOR THE PURPOSE , TO COVER THE COST (2023, BY SIGNING TH WITHIN THIS APPLICATION TO THI ON WITH THIS APPLICATION, IF SUCH	of This Application, has his application, I agre e public. The city is	5 BEEN PAID TO E THAT THE CI ALSO AUTHOF) THE CITY OF ITY OF ROCKW RIZED AND PE	ROCKWALL ON TI 'ALL (I.E. "CITY") I RMITTED TO REI	HIS THE S AUTHORIZED PRODUCE ANY	AND PERMIT COPYRIGHTE	TED TO PROVIDE
GIVEN UNDER MY HAND A	AND SEAL OF OFFICE ON THIS THE	DAY OF DC.	ember	20	16	A	ASHLEY JO	11(1
	OWNER'S SIGNATURE	A	5			.0.	Notary ID # 1	100 1
NOTARY PUBLIC IN AND I	FOR THE STATE OF TEXAS	shlip			MY COMMI	SSIUN EXPINES	,	





City of Rockwall Planning & Zoning Department 385 S. Goliad Street Rockwall, Texas 75087 (P): (972) 771-7745 (W): www.rockwall.com

The City of Rockwall GIS maps are continually under development and therefore subject to change without notice. While we endeavor to provide timely and accurate information, we make no guarantees. The City of Rockwall makes no warranty, express or implied, including warranties of merchantability and fitness for a particular purpose. Use of the information is the sole responsibility of the user.



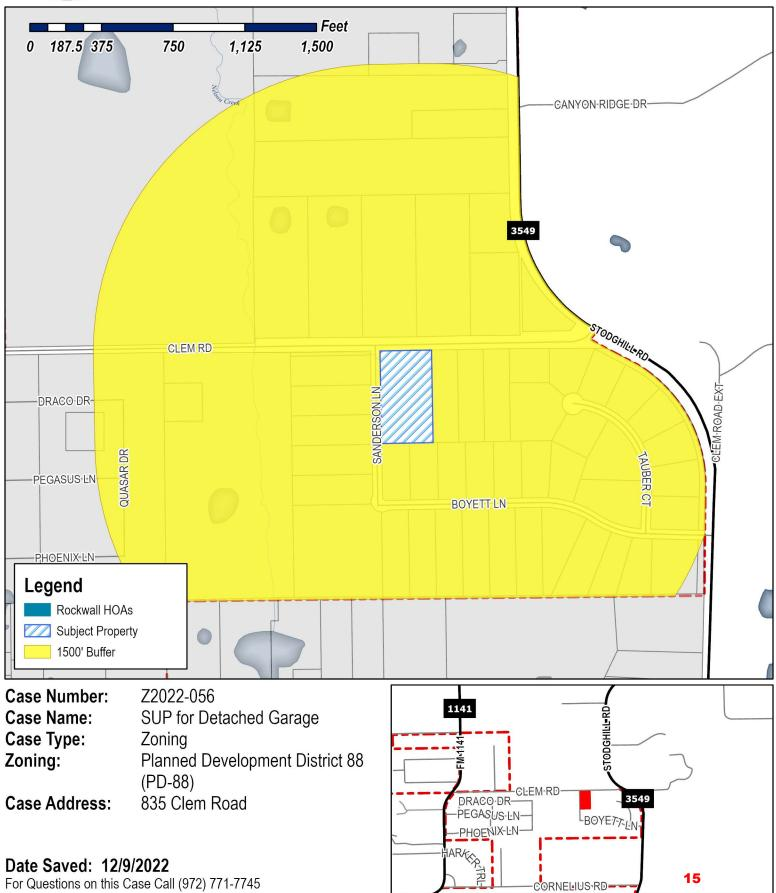
City of Rockwall

385 S. Goliad Street Rockwall, Texas 75087 (P): (972) 771-7745 (W): www.rockwall.com

The City of Rockwall GIS maps are continually under development and therefore subject to change without notice. While we endeavor to provide timely and accurate information, we make no guarantees. The City of Rockwall makes no warranty, express or implied, including warranties of merchantability and fitness for a particular purpose. Use of the information is the sole responsibility of the user.

CORNELIUS RD





For Questions on this Case Call (972) 771-7745

Ross, Bethany

From:	Guevara, Angelica
Sent:	Wednesday, December 14, 2022 3:01 PM
Cc:	Miller, Ryan; Ross, Bethany; Chapin, Sarah; Lee, Henry
Subject:	Neighborhood Notification Program [Z2022-056]
Attachments:	Public Notice Z2022-056.pdf; HOA Map (12.12.2022).pdf

HOA/Neighborhood Association Representative:

Per your participation in the <u>Neighborhood Notification Program</u>, you are receiving this notice to inform your organization that a zoning case has been filed with the City of Rockwall that is located within 1,500-feet of the boundaries of your neighborhood. As the contact listed for your organization, you are encouraged to share this information with the residents of your subdivision. Please find the attached map detailing the property requesting to be rezoned in relation to your subdivision boundaries. Additionally, below is the summary of the zoning case that will be published in the Rockwall Herald Banner on <u>December 16, 2022</u>. The Planning and Zoning Commission will hold a public hearing on <u>Tuesday, January 10, 2023 at 6:00 PM</u>, and the City Council will hold a public hearing on <u>Tuesday, January 17, 2023 at 6:00 PM</u>. Both hearings will take place at 6:00 PM at City Hall, 385 S. Goliad, Rockwall, TX 75087.

All interested parties are encouraged to submit public comments via email to <u>Planning@rockwall.com</u> at least 30 minutes in advance of the meeting. Please include your name, address, and the case number your comments are referring to. These comments will be read into the record during each of the public hearings. Additional information on all current development cases can be found on the City's website: <u>https://sites.google.com/site/rockwallplanning/development/development-cases.</u>

Z2022-056: SUP for Detached Garage at 835 Clem Road

Hold a public hearing to discuss and consider a request by Matthew Benedetto for the approval of a <u>Specific Use Permit (SUP)</u> for a *Detached Garage* on a three (3) acre parcel of land identified as Lot 19, Block A, Northgate Addition, City of Rockwall, Rockwall County, Texas, zoned Planned Development District 88 (PD-88) for Single-Family 1 (SF-1) District land uses, addressed as 835 Clem Road, and take any action necessary.

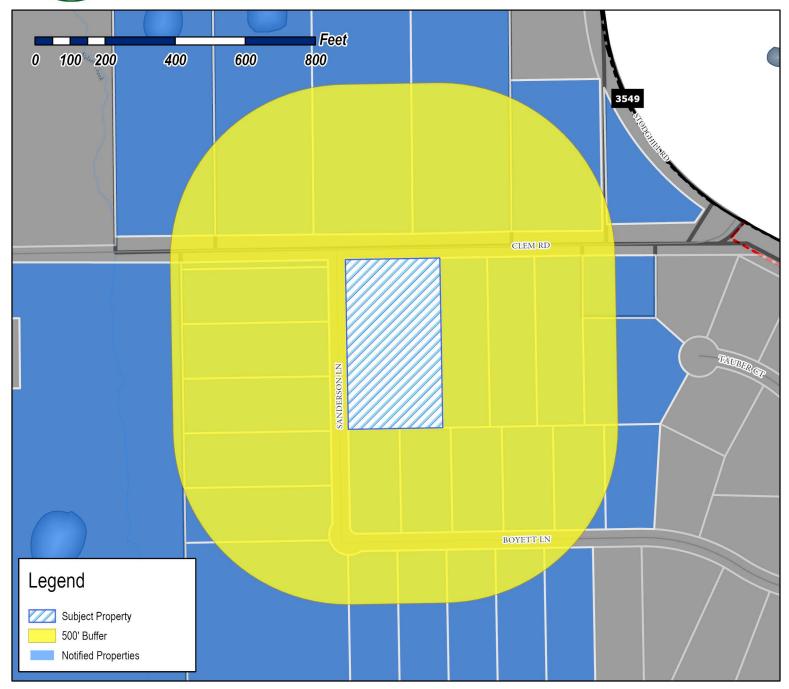
Thank you,

Angelica Guevara

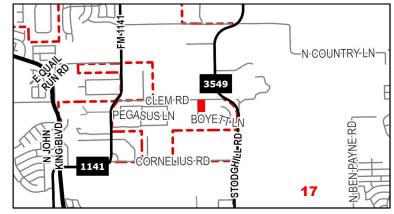
Planning Technician Oty of Rockwall Planning & Zoning 385 S. Goliad Street Rockwall, TX 75087 Office: 972-771-7745 Direct: 972-772-6438 City of Rockwall Planning & Zoning Department 385 S. Goliad Street

Planning & Zoning Departn 385 S. Goliad Street Rockwall, Texas 75087 (P): (972) 771-7745 (W): www.rockwall.com The City of Rockwall GIS maps are continually under development and therefore subject to change without notice. While we endeavor to provide timely and accurate information, we make no guarantees. The City of Rockwall makes no warranty, express or implied, including warranties of merchantability and fitness for a particular purpose. Use of the information is the sole responsibility of the user.





Case Number:Z2022-056Case Name:SUP for Detached GarageCase Type:ZoningZoning:Planned Development District 88
(PD-88)Case Address:835 Clem Road



Date Saved: 12/9/2022 For Questions on this Case Call: (972) 771-7746 SWIATKIEWICZ CHRISTINE AND GABRIEL 1167 ROLLING MEADOW LAVON, TX 75166

NORTHGATE ROCKWALL HOMEOWNERS ASSOCIATIONS INC 1189 WATERS EDGE DRIVE ROCKWALL, TX 75087

> WADE JON AND JENNIFER 1985 CLUB LAKE CIRCLE ROCKWALL, TX 75087

RESIDENT 2201 SANDERSON LN ROCKWALL, TX 75087

RESIDENT 2219 SANDERSON LN ROCKWALL, TX 75087

OWNBY MITCH AND SANDRA 255 COUNTRY CLUB DR HEATH, TX 75032

MEREDITH WILLIAM AND AMBER 3005 SPYGLASS FORNEY, TX 75126

WALRAVEN KEITH & MEREDITH 402 FLORENCE DR FATE, TX 75087

> RESIDENT 611 CLEM RD ROCKWALL, TX 75087

CANAVAN JOHN P & RITA 714 CLEM RD ROCKWALL, TX 75087 JOYCE MICHAEL RYAN AND MEREDITH MCLEROY 1189 WATERS EDGE DRIVE ROCKWALL, TX 75087

> WOLFF RYAN & RACHEL 1306 SALINAS DRIVE ROCKWALL, TX 75087

OCONNOR MICHAEL TYLER & ASHLEY ELISA 208 CHATFIELD DRIVE ROCKWALL, TX 75087

> RESIDENT 2207 SANDERSON LN ROCKWALL, TX 75087

RESIDENT 2225 SANDERSON LN ROCKWALL, TX 75087

PARTNERS IN BUILDING LP 2901 WEST SAM HOUSTON PARKWAY NORTH SUITE C-250 HOUSTON, TX 77043

SANDERSON PERRY AND AMY

4013 ENCLAVE LANE

ROWLETT, TX 75089

PARTNERS IN BUILDING LP 2901 WEST SAM HOUSTON PARKWAY NORTH SUITE C-250 HOUSTON, TX 77043

> ARTERBURN TREVOR AND DESIRI 402 COUNTRY RIDGE ROCKWALL, TX 75087

> > ARTERBURN ANDREW

605 HIGHLAND DRIVE

ROCKWALL, TX 75087

BRYANT ERIC AND SAMANTHA 593 LOUDER WAY ROCKWALL, TX 75087

RECHTIENE JOSEPH S AND LARISA A 619 ELEANOR DRIVE FATE, TX 75087

> BELL SALLY REDDICK 768 CLEM RD ROCKWALL, TX 75087

MASON RICHARD L 682 CANNON DRIVE ROCKWALL, TX 75087

RESIDENT 803 BOYETT LN ROCKWALL, TX 75087

INSPIRED HOMES TX LLC 1189 WATERS EDGE DRIVE ROCKWALL, TX 75087

MCCALLUM CRAIG WILLIAM 1983 N STODGHILL RD ROCKWALL, TX 75087

> RESIDENT 2121 TAUBER CT ROCKWALL, TX 75087

> RESIDENT 2213 SANDERSON LN ROCKWALL, TX 75087

RESIDENT 2231 SANDERSON LN ROCKWALL, TX 75087

RESIDENT 804 BOYETT LN ROCKWALL, TX 75087

RESIDENT 813 BOYETT LN ROCKWALL, TX 75087

RESIDENT 820 BOYETT LN ROCKWALL, TX 75087

RESIDENT 826 BOYETT LN ROCKWALL, TX 75087

STANLEY STEVEN B AND ROBIN C 891 CLEM RD ROCKWALL, TX 75087

> RESIDENT 901 CLEM RD ROCKWALL, TX 75087

TURNHAM DAVID & LORI 950 CLEM RD ROCKWALL, TX 75087

COUCH DAVID AND JULIE 988 SAFFLOWER ROCKWALL, TX 75087

RESIDENT 807 BOYETT LN ROCKWALL, TX 75087

RESIDENT 814 BOYETT LN ROCKWALL, TX 75087

SHLENSKY HOWARD J & DARLA A 820 CLEM RD ROCKWALL, TX 75087

> RESIDENT 832 BOYETT LN ROCKWALL, TX 75087

892 CLEM ROAD ROCKWALL, TX 75087

BENEDETTO MATTHEW AND STEPHANIE 907 W HOLIDAY ROAD ROCKWALL, TX 75087

> RESIDENT 961 CLEM RD ROCKWALL, TX 75087

PAYNE ADAM J AND ELIZABETH A 808 BOYETT LN ROCKWALL, TX 75087

> RESIDENT 819 BOYETT LN ROCKWALL, TX 75087

RESIDENT 825 BOYETT LN ROCKWALL, TX 75087

RESIDENT 835 CLEM RD ROCKWALL, TX 75087

BUTLER ZACHARY AND COURTNEY 9 CRESTVIEW CIR ROCKWALL, TX 75087

> BENNETT JILL M 936 CLEM RD ROCKWALL, TX 75087

> AIRHEART REBECCA 961 CLEM RD ROCKWALL, TX 75087

MOREAU ROBERT G JR & SHERRY L

PUBLIC NOTICE

Property Owner and/or Resident of the City of Rockwall:

You are hereby notified that the City of Rockwall Planning and Zoning Commission and City Council will consider the following application:

Z2022-056: SUP for a Detached Garage at 835 Clem Road

Hold a public hearing to discuss and consider a request by Matthew Benedetto for the approval of a <u>Specific Use Permit (SUP)</u> for a Detached Garage on a three (3) acre parcel of land identified as Lot 19, Block A, Northgate Addition, City of Rockwall, Rockwall County, Texas, zoned Planned Development District 88 (PD-88) for Single-Family 1 (SF-1) District land uses, addressed as 835 Clem Road, and take any action necessary.

For the purpose of considering the effects of such a request, the Planning and Zoning Commission will hold a public hearing on <u>Tuesday, January 10, 2023 at 6:00</u> <u>PM</u>, and the City Council will hold a public hearing on <u>Tuesday, January 17, 2023 at 6:00 PM</u>. These hearings will be held in the City Council Chambers at City Hall, 385 S. Goliad Street.

As an interested property owner, you are invited to attend these meetings. If you prefer to express your thoughts in writing please return the form to:

Bethany Ross Rockwall Planning and Zoning Dept. 385 S. Goliad Street Rockwall, TX 75087

You may also email your comments to the Planning Department at planning@rockwall.com. If you choose to email the Planning Department please include your name and address for identification purposes.

Your comments must be received by Tuesday, January 17, 2023 at 4:00 PM to ensure they are included in the information provided to the City Council.

Sincerely,

Ryan Miller, AICP Director of Planning & Zoning



MORE INFORMATION ON THIS CASE CAN BE FOUND AT: https://sites.google.com/site/rockwallplanning/development/development-cases

- - PLEASE RETURN THE BELOW FORM

Case No. Z2022-056: SUP for a Detached Garage at 835 Clem Road

Please place a check mark on the appropriate line below:

I am in favor of the request for the reasons listed below.

I am opposed to the request for the reasons listed below.

Name:

Address:

Tex. Loc. Gov. Code, Sec. 211.006 (d) If a proposed change to a regulation or boundary is protested in accordance with this subsection, the proposed change must receive, in order to take effect, the affirmative vote of at least three-fourths of all members of the governing body. The protest must be written and signed by the owners of at least 20 percent of either: (1) the area of the lots or land covered by the proposed change; or (2) the area of the lots or land immediately adjoining the area covered by the proposed change and extending 200 feet from that area.

PLEASE SEE LOCATION MAP OF SUBJECT PROPERTY ON THE BACK OF THIS NOTICE

PUBLIC NOTICE 🥶

CITY OF ROCKWALL PLANNING AND ZONING DEPARTMENT PHONE: (972) 771-7745 EMAIL: PLANNING@ROCKWALL.COM

Property Owner and/or Resident of the City of Rockwall:

You are hereby notified that the City of Rockwall Planning and Zoning Commission and City Council will consider the following application:

Z2022-056: SUP for a Detached Garage at 835 Clem Road

Hold a public hearing to discuss and consider a request by Matthew Benedetto for the approval of a Specific Use Permit (SUP) for a Detached Garage on a three (3) acre parcel of land identified as Lot 19, Block A, Northgate Addition, City of Rockwall, Rockwall County, Texas, zoned Planned Development District 88 (PD-88) for Single-Family 1 (SF-1) District land uses, addressed as 835 Clem Road, and take any action necessary.

For the purpose of considering the effects of such a request, the Planning and Zoning Commission will hold a public hearing on Tuesday, January 10, 2023 at 6:00 PM, and the City Council will hold a public hearing on Tuesday, January 17, 2023 at 6:00 PM. These hearings will be held in the City Council Chambers at City Hall, 385 S. Goliad Street.

As an interested property owner, you are invited to attend these meetings. If you prefer to express your thoughts in writing please return the form to:

Bethany Ross Rockwall Planning and Zoning Dept. 385 S. Goliad Street Rockwall, TX 75087

You may also email your comments to the Planning Department at planning@rockwall.com. If you choose to email the Planning Department please include your name and address for identification purposes.

Your comments must be received by Tuesday, January 17, 2023 at 4:00 PM to ensure they are included in the information provided to the City Council.

Sincerely,

Ryan Miller, AICP Director of Planning & Zoning



MORE INFORMATION ON THIS CASE CAN BE FOUND AT: https://sites.google.com/site/rockwallplanning/development/development-cases

PLEASE RETURN THE BELOW FORM

Case No. Z2022-056: SUP for a Detached Garage at 835 Clem Road

Please place a check mark on the appropriate line below:

I am in favor of the request for the reasons listed below.

I am opposed to the request for the reasons listed below.

	mr.	Benedet	tto be	ulds a	- Jine	chame
œ	nd A	Beneder	rtain	that u	his pla	n you
be	ildin	g a de	tach	ed gran	age w	ill be
10	quale	y as in	mpres	sive.	0	
Name:	DHVI	BILOK	el Tu	RNHAM	ר	
		CLEM				5087

A

Tex. Loc. Gov. Code, Sec. 211.006 (d). If a proposed change to a regulation or boundary is protested in accordance with this subsection, the proposed change must receive, in order to take effect, the affirmative vote of at least three-fourths of all members of the governing body. The protest must be written and signed by the owners of at least 20 percent of either: (1) the area of the lots or land covered by the proposed change; or (2) the area of the lots or land immediately adjoining the area covered by the proposed change and extending 200 feet from that area.

PLEASE SEE LOCATION MAP OF SUBJECT PROPERTY ON THE BACK OF THIS NOTICE

PUBLIC NOTICE

CITY OF ROCKWALL PLANNING AND ZONING DEPARTMENT PHONE: (972) 771-7745 EMAIL: PLANNING@ROCKWALL.COM

Property Owner and/or Resident of the City of Rockwall:

You are hereby notified that the City of Rockwall Planning and Zoning Commission and City Council will consider the following application:

Z2022-056: SUP for a Detached Garage at 835 Clem Road

Hold a public hearing to discuss and consider a request by Matthew Benedetto for the approval of a <u>Specific Use Permit (SUP)</u> for a Detached Garage on a three (3) acre parcel of land identified as Lot 19, Block A, Northgate Addition, City of Rockwall, Rockwall County, Texas, zoned Planned Development District 88 (PD-88) for Single-Family 1 (SF-1) District land uses, addressed as 835 Clem Road, and take any action necessary.

For the purpose of considering the effects of such a request, the Planning and Zoning Commission will hold a public hearing on <u>Tuesday, January 10, 2023 at 6:00</u> <u>PM</u>, and the City Council will hold a public hearing on <u>Tuesday, January 17, 2023 at 6:00</u> <u>PM</u>. These hearings will be held in the City Council Chambers at City Hall, 385 S. Goliad Street.

As an interested property owner, you are invited to attend these meetings. If you prefer to express your thoughts in writing please return the form to:

Bethany Ross Rockwall Planning and Zoning Dept. 385 S. Goliad Street Rockwall, TX 75087

You may also email your comments to the Planning Department at planning@rockwall.com. If you choose to email the Planning Department please include your name and address for identification purposes.

Your comments must be received by Tuesday, January 17, 2023 at 4:00 PM to ensure they are included in the information provided to the City Council.

Sincerely,

Ryan Miller, AICP

Director of Planning & Zoning



MORE INFORMATION ON THIS CASE CAN BE FOUND AT: https://sites.google.com/site/rockwallplanning/development/development-cases

- - PLEASE RETURN THE BELOW FORM

Case No. Z2022-056: SUP for a Detached Garage at 835 Clem Road

Please place a check mark on the appropriate line below:

I am in favor of the request for the reasons listed below.

I am opposed to the request for the reasons listed below.

The house is beautiful and a great addition to the area
I an sure the detached garage will be as beartiful as the
existing bone. It is also traked backin the trees and will be hidden from the street
Name: Dean Drapper, Inspired Hores
Address: The Tor Justin Rd. Rockwall, TX 75087

Tex. Loc. Gov. Code, Sec. 211.006 (d) If a proposed change to a regulation or boundary is protested in accordance with this subsection, the proposed change must receive, in order to take effect, the affirmative vote of at least three-fourths of all members of the governing body. The protest must be written and signed by the owners of at least 20 percent of either: (1) the area of the lots or land covered by the proposed change; or (2) the area of the lots or land immediately adjoining the area covered by the proposed change and extending 200 feet from that area.

PLEASE SEE LOCATION MAP OF SUBJECT PROPERTY ON THE BACK OF THIS NOTICE

PLEASE RETURN THE BELOW FORM

Case No. Z2022-056: SUP for a Detached Garage at 835 Clem Road

Please place a check mark on the appropriate line below:

I am in favor of the request for the reasons listed below.

I am opposed to the request for the reasons listed below.

He has the land & takes care of his property very

Name:

Howard Shlensky 820 Clem Rdl

Address:

Tex. Loc. Gov. Code, Sec. 211.006 (d) If a proposed change to a regulation or boundary is protested in accordance with this subsection, the proposed change must receive, in order to take effect, the affirmative vote of at least three-fourths of all members of the governing body. The protest must be written and signed by the owners of at least 20 percent of either: (1) the area of the lots or land covered by the proposed change; or (2) the area of the lots or land immediately adjoining the area covered by the proposed change and extending 200 feet from that area.

PLEASE SEE LOCATION MAP OF SUBJECT PROPERTY ON THE BACK OF THIS NOTICE

PUBLIC NOTICE

CITY OF ROCKWALL PLANNING AND ZONING DEPARTMENT PHONE: (972) 771-7745 EMAIL: PLANNING@ROCKWALL.COM

Property Owner and/or Resident of the City of Rockwall:

You are hereby notified that the City of Rockwall Planning and Zoning Commission and City Council will consider the following application:

Z2022-056: SUP for a Detached Garage at 835 Clem Road

Hold a public hearing to discuss and consider a request by Matthew Benedetto for the approval of a <u>Specific Use Permit (SUP)</u> for a Detached Garage on a three (3) acre parcel of land identified as Lot 19, Block A, Northgate Addition, City of Rockwall, Rockwall County, Texas, zoned Planned Development District 88 (PD-88) for Single-Family 1 (SF-1) District land uses, addressed as 835 Clem Road, and take any action necessary.

For the purpose of considering the effects of such a request, the Planning and Zoning Commission will hold a public hearing on <u>Tuesday, January 10, 2023 at 6:00</u> <u>PM</u>, and the City Council will hold a public hearing on <u>Tuesday, January 17, 2023 at 6:00</u> <u>PM</u>. These hearings will be held in the City Council Chambers at City Hall, 385 S. Goliad Street.

As an interested property owner, you are invited to attend these meetings. If you prefer to express your thoughts in writing please return the form to:

Bethany Ross Rockwall Planning and Zoning Dept. 385 S. Goliad Street Rockwall, TX 75087

You may also email your comments to the Planning Department at planning@rockwall.com. If you choose to email the Planning Department please include your name and address for identification purposes.

Your comments must be received by Tuesday, January 17, 2023 at 4:00 PM to ensure they are included in the information provided to the City Council.

Sincerely,

Ryan Miller, AICP

Director of Planning & Zoning





- - PLEASE RETURN THE BELOW FORM

Case No. Z2022-056: SUP for a Detached Garage at 835 Clem Road

Please place a check mark on the appropriate line below:

I am in favor of the request for the reasons listed below.

I am opposed to the request for the reasons listed below.

We believe it is a high quality structure and will match the rest of the beautiful build on this lot. Thunks! Merelth

Meredith Joyce 2201 Sandersonly Rockwall, TX Name: Address:

Tex. Loc. Gov. Code, Sec. 211.006 (d) If a proposed change to a regulation or boundary is protested in accordance with this subsection, the proposed change must receive, in order to take effect, the affirmative vote of at least three-fourths of all members of the governing body. The protest must be written and signed by the owners of at least 20 percent of either: (1) the area of the lots or land covered by the proposed change; or (2) the area of the lots or land immediately adjoining the area covered by the proposed change; or (2) the area of the lots or land immediately adjoining the area covered by the proposed change and extending 200 feet from that area.

PLEASE SEE LOCATION MAP OF SUBJECT PROPERTY ON THE BACK OF THIS NOTICE

PUBLIC NOTICE

CITY OF ROCKWALL PLANNING AND ZONING DEPARTMENT PHONE: (972) 771-7745 EMAIL: PLANNING@ROCKWALL.COM

Property Owner and/or Resident of the City of Rockwall:

You are hereby notified that the City of Rockwall Planning and Zoning Commission and City Council will consider the following application:

Z2022-056: SUP for a Detached Garage at 835 Clem Road

Hold a public hearing to discuss and consider a request by Matthew Benedetto for the approval of a <u>Specific Use Permit (SUP)</u> for a Detached Garage on a three (3) acre parcel of land identified as Lot 19, Block A, Northgate Addition, City of Rockwall, Rockwall County, Texas, zoned Planned Development District 88 (PD-88) for Single-Family 1 (SF-1) District land uses, addressed as 835 Clem Road, and take any action necessary.

For the purpose of considering the effects of such a request, the Planning and Zoning Commission will hold a public hearing on <u>Tuesday, January 10, 2023 at 6:00</u> PM, and the City Council will hold a public hearing on <u>Tuesday, January 17, 2023 at 6:00 PM</u>. These hearings will be held in the City Council Chambers at City Hall, 385 S. Goliad Street.

As an interested property owner, you are invited to attend these meetings. If you prefer to express your thoughts in writing please return the form to:

Bethany Ross Rockwall Planning and Zoning Dept. 385 S. Goliad Street Rockwall, TX 75087

You may also email your comments to the Planning Department at planning@rockwall.com. If you choose to email the Planning Department please include your name and address for identification purposes.

Your comments must be received by Tuesday, January 17, 2023 at 4:00 PM to ensure they are included in the information provided to the City Council.

Sincerely,

Ryan Miller, AICP Director of Planning & Zoning



MORE INFORMATION ON THIS CASE CAN BE FOUND AT: https://sites.google.com/site/rockwallplanning/development/development-cases

--- PLEASE RETURN THE BELOW FORM

Case No. Z2022-056: SUP for a Detached Garage at 835 Clem Road

Please place a check mark on the appropriate line below:

am in favor of the request for the reasons listed below.

I am opposed to the request for the reasons listed below.

has subsided all required dues to the HOA t and loop a nese inprovements have been approved by the HOA and are in th spirit of the development. The material's being used are also the pristing structure and surrounding hours Michael Jorce HOA Resident Northgate Name: Justin 20 Rockwell TX 75087 Address: 767

Tex. Loc. Gov. Code, Sec. 211.006 (d). If a proposed change to a regulation or boundary is protested in accordance with this subsection, the proposed change must receive, in order to take effect, the affirmative vote of at least three-fourths of all members of the governing body. The protest must be written and signed by the owners of at least 20 percent of either: (1) the area of the lots or land covered by the proposed change; or (2) the area of the lots or land immediately adjoining the area covered by the proposed change and extending 200 feet from that area.

PLEASE SEE LOCATION MAP OF SUBJECT PROPERTY ON THE BACK OF THIS NOTICE

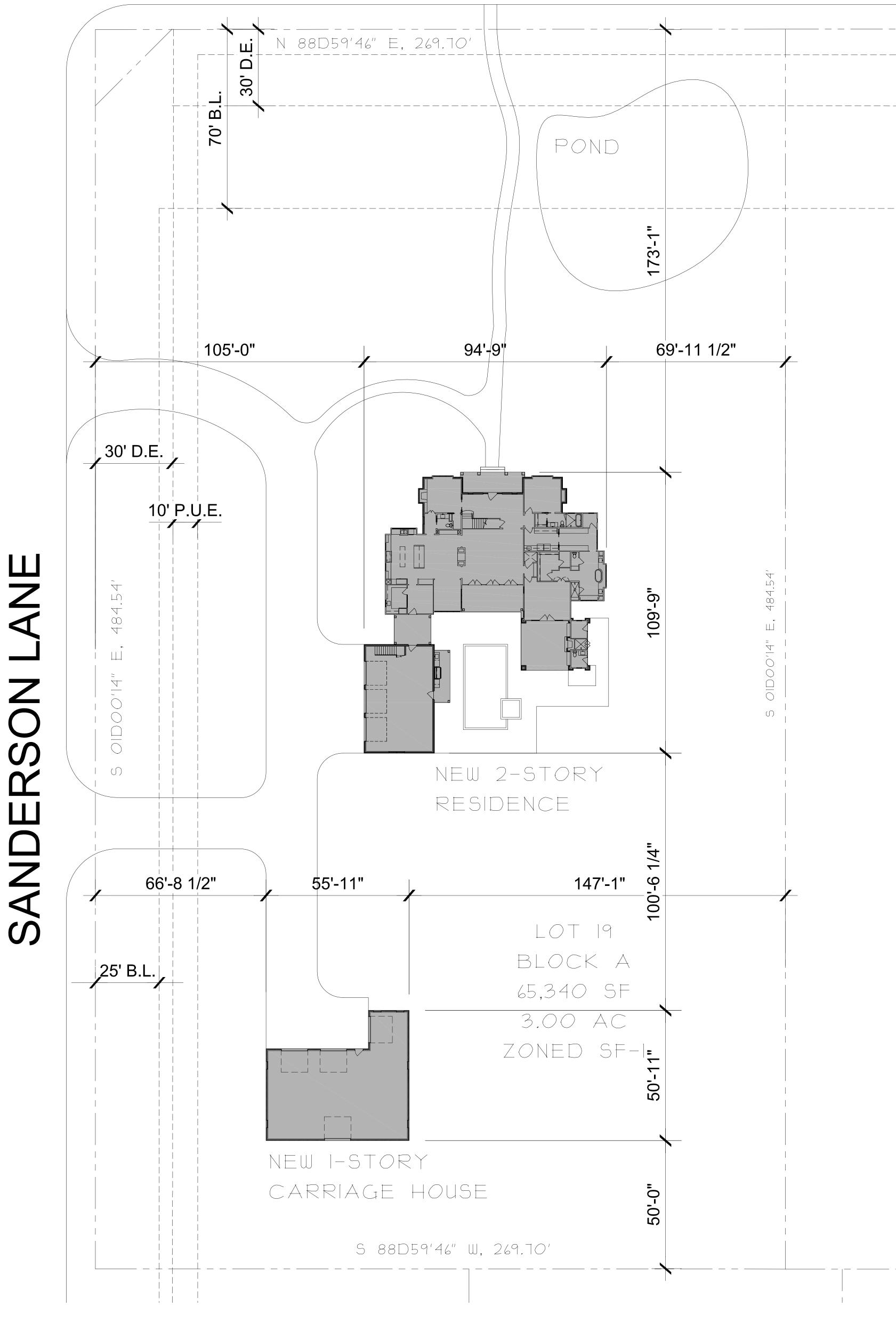
FRONT ELEVATION **BENEDETTO RESIDENCE** CARRIAGE HOUSE

SHEET INDEX

A-1.0	COVER SHEET
A-2.1	SITE PLAN
A-7.2	CARRIAGE HOUSE PLANS AND EI
A-7.3	CARRIAGE HOUSE ROOF, POWER

SQUARE FOOTAGE	
2,247 SF	CARRIAGE HOUSE

ELEVATIONS ER, WINDOW SCHEDULE



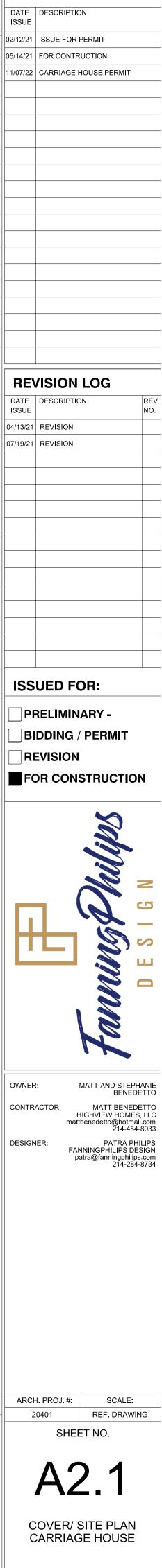
CLEM ROAD

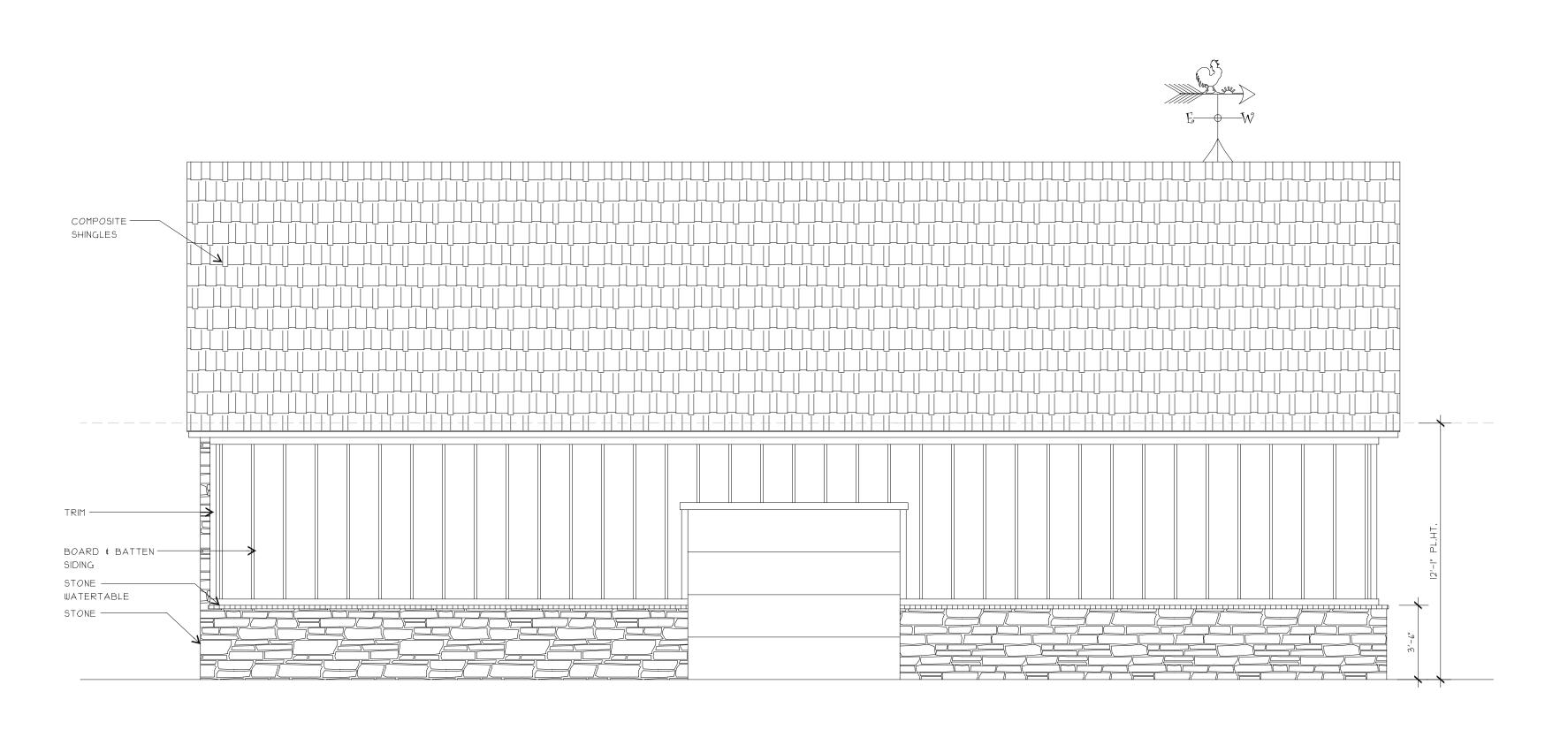


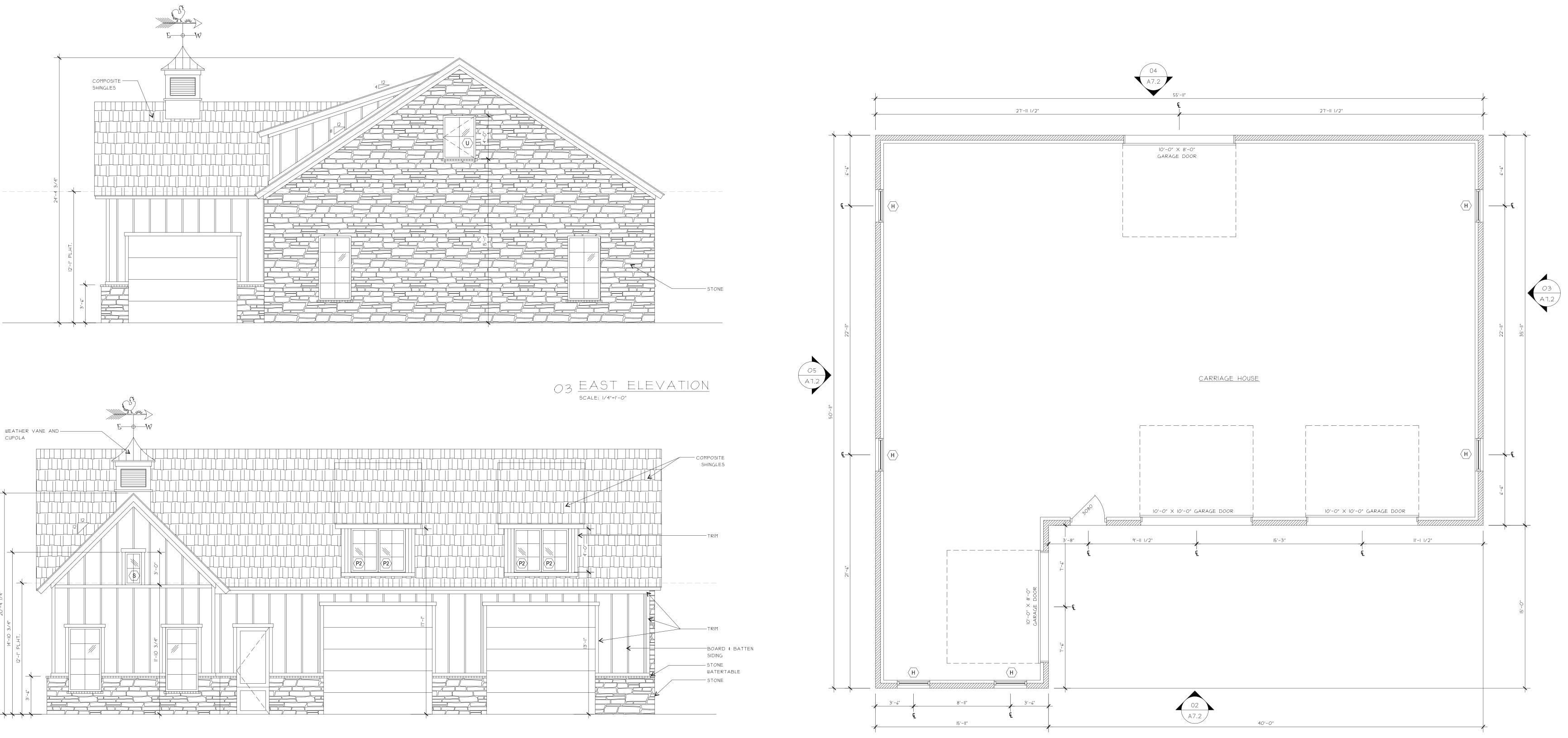


ROCKWALL, TX 75087

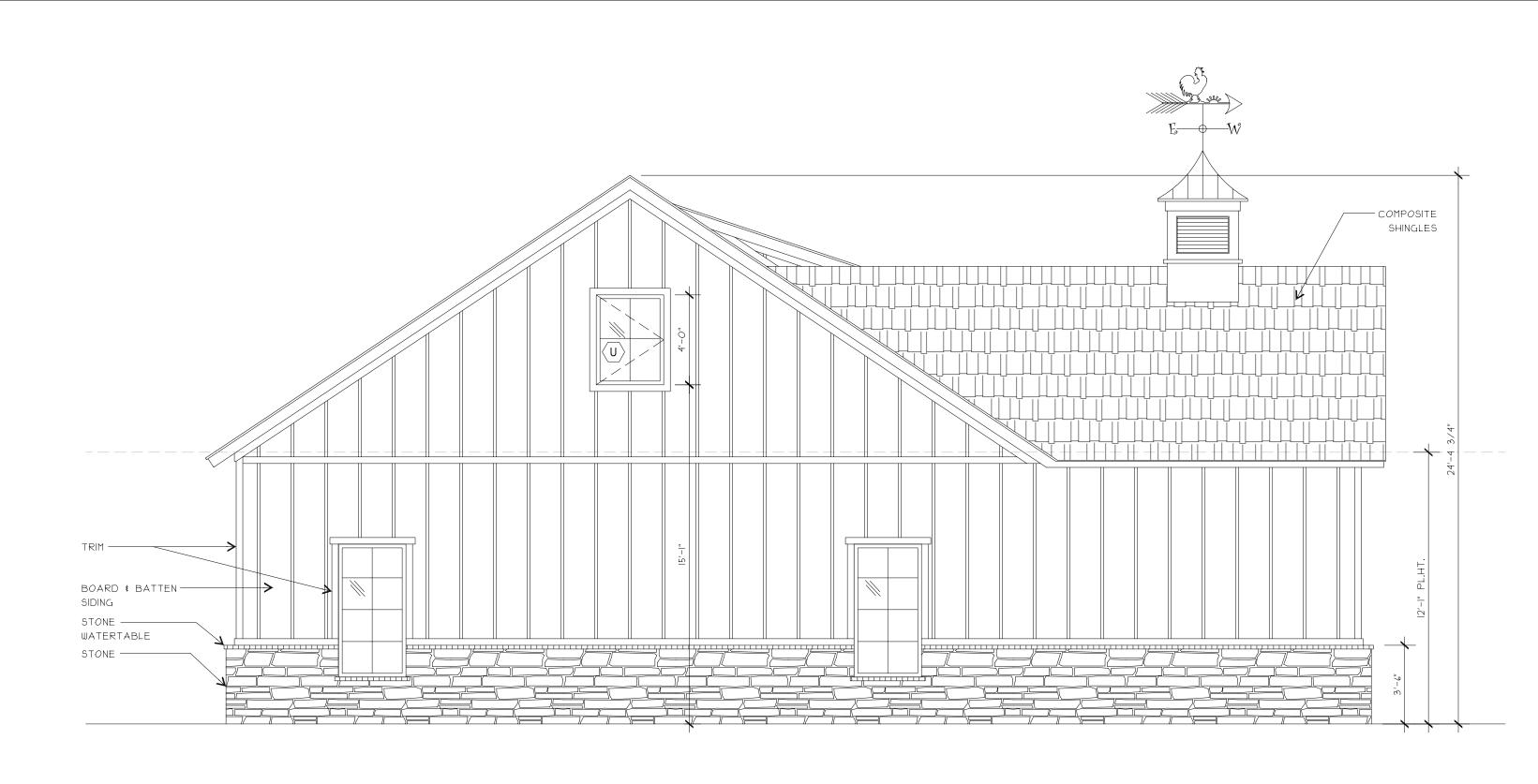
ISSUE LOG












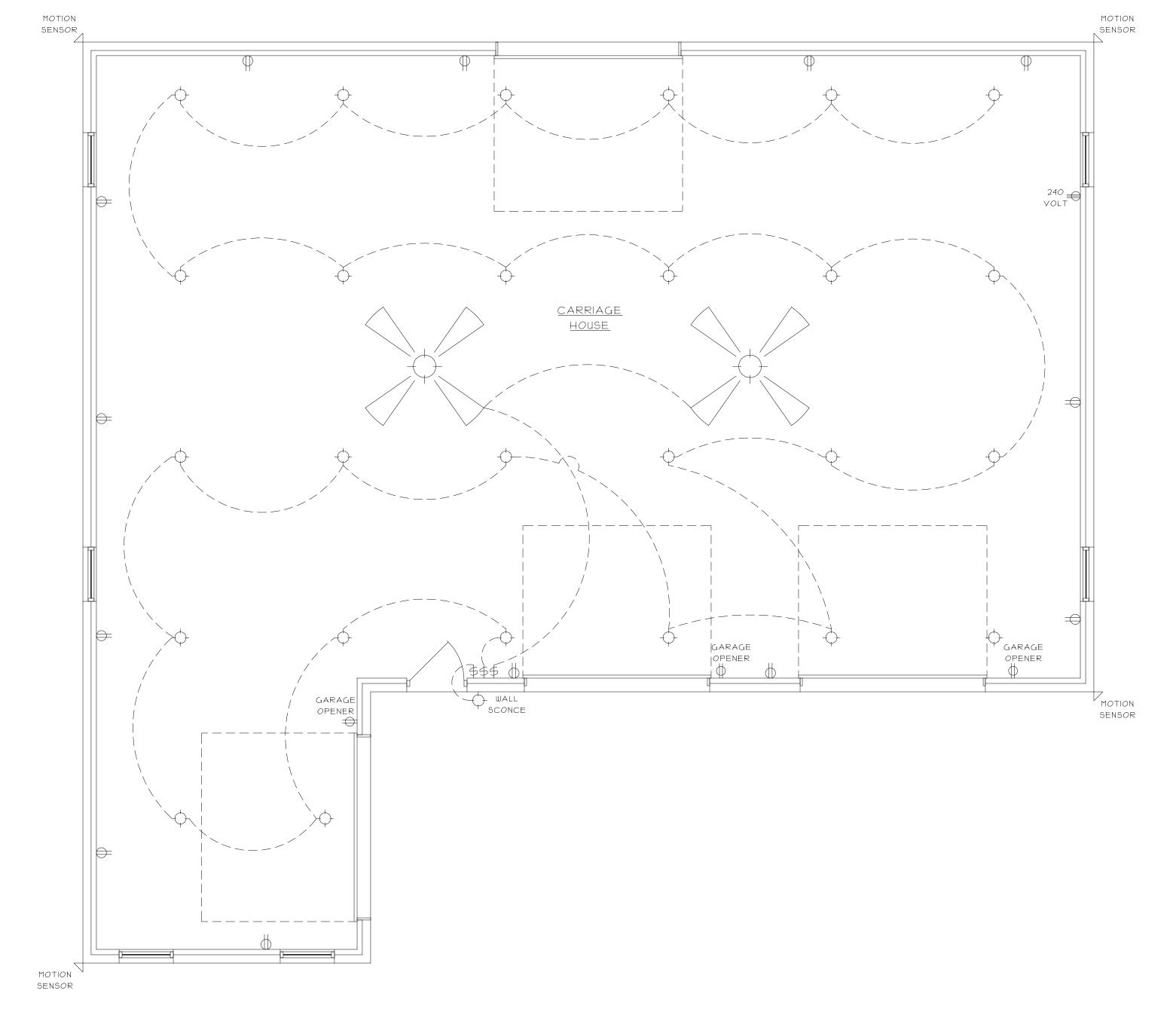
 $O4 \frac{NORTH ELEVATION}{_{SCALE: 1/4''=1'-0''}}$

 $O5 \quad \underbrace{\text{WEST ELEVATION}}_{\text{SCALE: 1/4"=1'-0"}}$

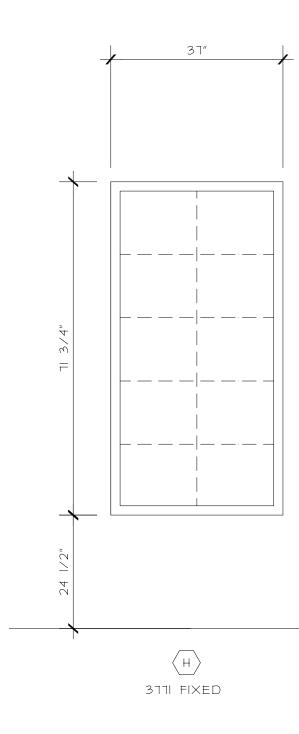


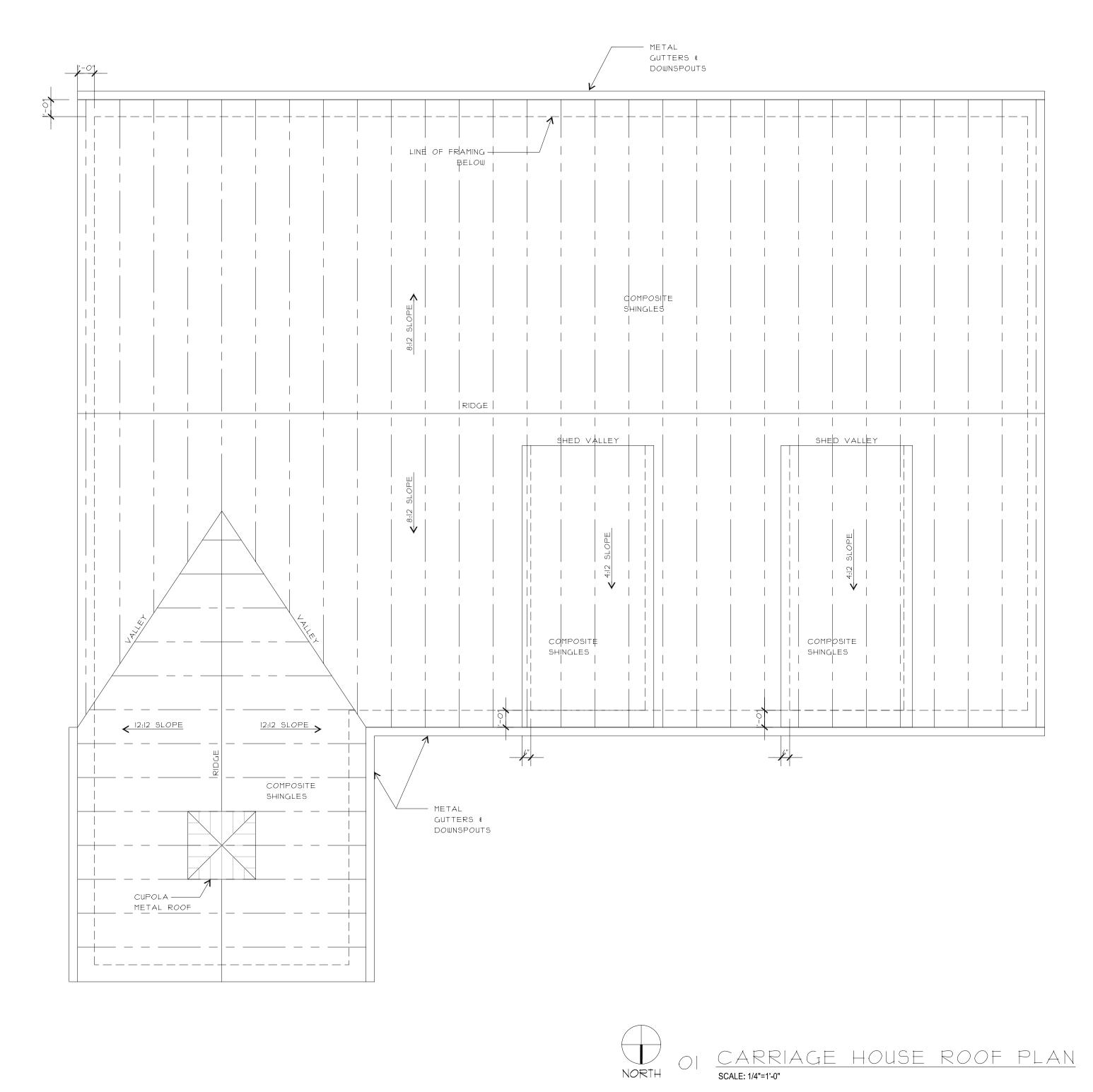


ELECTRICAL NOTES:	ELE	CTRICAL SCHEDULE
1.) CONSULT LOCAL UTILITY & LOCAL CODES FOR PROPER GROUNDING REQUIREMENTS.	SYMBOL	DESCRIPTION
2.) RECEPTACLES SHALL BE SPACED ACCORDINGLY SO THAT AT NO POINT	\$	
ALONG THE FLOOR LINE IS MORE THAN 6'-0" FROM AN OUTLET. NO SPACES		SINGLE POLE SWITCH
FURTHER APART THAN 12" UNLESS NOTED OTHERWISE OR PER ANY SPECIFIC CODES.	\$ ₃	3 WAY SWITCH
3.) ALL RECEPTACLES IN BATHROOMS, GARAGES, OR OUTDOORS SHALL BE	$ $ \oplus	110V OUTLET
PROTECTED BY A GROUND FAULT INTERRUPTION SYSTEM (GFI) AND AS		
NOTED ON THE DRAWINGS. 4.) OUTLET BOXES IN WALL BETWEEN THE LIVING AREA & THE GARAGE	$ $ \bigcirc	220V OUTLET
SHALL BE METAL OR U.L. APPROVED PLASTIC.	↓ FP	FLOOR OUTLET
5.) SMOKE DETECTORS SHALL BE PLACED NO MORE THAN 12" FROM CLG.		RECESSED CAN FIXTURE
AND 3'-0" FROM DUCT OPENINGS. DETECTORS SHALL BE PERMANENTLY WIRED AND INTERCONNECTED. PROTECT ALL SLEEPING AREAS PER CODE.		
6.) SWITCH PLATES TO BE PLACED AT 42" ABOVE FINISH FLOOR TO CENTER		CEILING MOUNT PENDANT FIXTURE
OF SWITCH TYPICAL.		PENDANT FIXTURE
7.) AT LEAST TWO 20 AMP SMALL APPLIANCES CIRCUITS SHALL BE PROVIDED TO SERVE THE KITCHEN, NOOK, & DINING AREAS. THESE		EXHAUST FAN
CIRCUITS ARE TO HAVE NO OTHER OUTLETS. CONFORM TO NEC ART		
220-3(C).		FLUORESCENT FIXTURE
8.) ALL LIGHTING FIXTURES LOCATED IN CLOSETS OR STORAGE AREAS SHALL BE LOCATED A MINIMUM OF 18" FROM ALL SHELVING.		OVER OR UNDERCOUNTER LIGHTING
9.)PROVIDE 150 AMP ELECTRICAL SERVICE PANEL WITH METER EQUIP.		SMOKE DETECTOR
10.) PROVIDE DISCONNECT SWITCH FOR AIR HANDLER IN SPACE REQUIRED.		
11.) PROVIDE OPTIONAL ELECTRICAL TO MASTER BATH TUB (OR AS REQUIRED) FOR WHIRLPOOL HOOK UP PER OWNER.		<u>C DETECTOR</u>
		GF GI WEATHER PROOF
		GFGROUND FAULT INTERCEPTOR
		LVLOW VOLTAGE
		OSOUTSIDE
		GDGARAGE DISPOSAL
		DWDIRECT WIRE
	NOTE:	ALL OUTLETS IN KITCHEN, GARAGE AND BATHROOMS TO BE G.F.I.

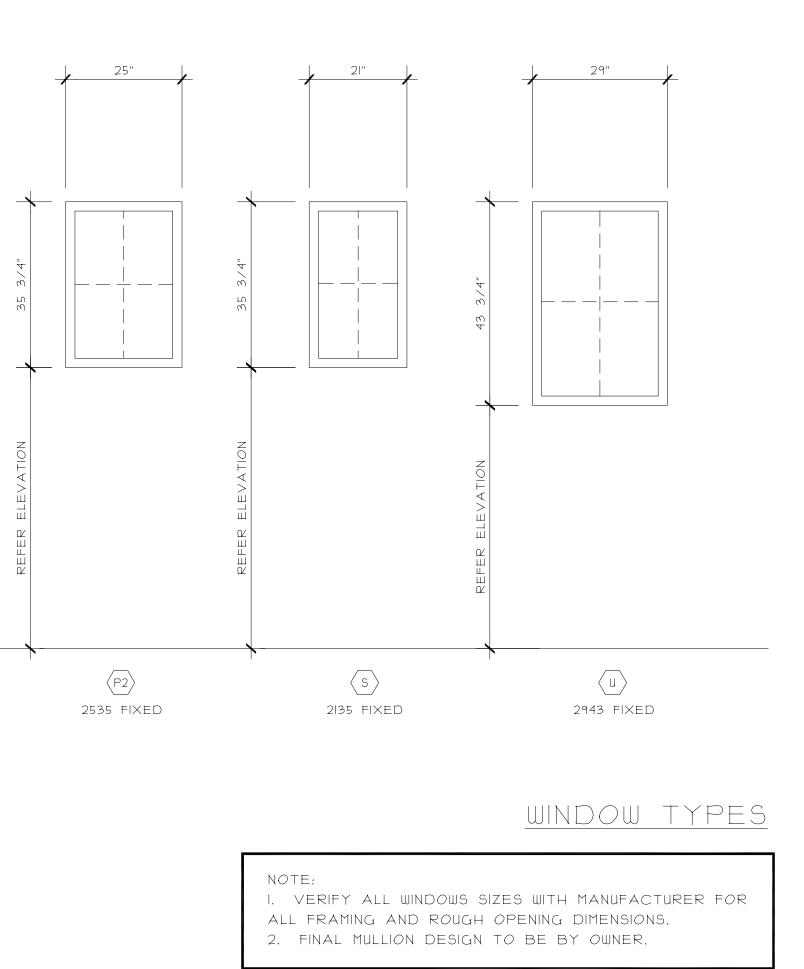


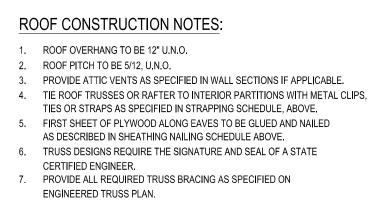














RESIDENCE ROCKWALL, TX

75087

ISSUE LOG DATE DESCRIPTION ISSUE 02/12/21 ISSUE FOR PERMIT 05/14/21 FOR CONTRUCTION 11/07/22 CARRIAGE HOUSE PERMIT **REVISION LOG** DATE DESCRIPTION ISSUE 04/13/21 REVISION 07/19/21 REVISION **ISSUED FOR:** PRELIMINARY -**BIDDING / PERMIT** FOR CONSTRUCTION \mathbf{x} MATT AND STEPHANIE BENEDETTO OWNER: MATT BENEDETTO HIGHVIEW HOMES, LLC mattbenedetto@hotmail.com 214-454-8033 CONTRACTOR: PATRA PHILIPS FANNINGPHILIPS DESIGN patra@fanningphilips.com 214-284-8734 DESIGNER: ARCH. PROJ. #: SCALE: 20401 REF. DRAWIN REF. DRAWING SHEET NO. A7.3 CARRIAGE HOUSE ROOF. Power, wdw schedule

-28



Northgate Rockwall HOA 767 Justin Road Rockwall, TX 75087

November 18, 2022


RE: Plan Review Outbuilding, 835 Clem Road, Northgate Rockwall

On November 18, 2022, I reviewed the submitted application for Outbuilding at 835 Clem Road, Northgate Rockwall, Lot 19, Block A. The submitted plans and elevations have been reviewed by the Architectural Control Committee (the "ACC"). The plans meet the requirements of the restrictions and governing documents for Northgate Rockwall.

This application has been approved.

Sincerely, Michael Ryan Joyce

Northgate Rockwall HOA President





CITY OF ROCKWALL

ORDINANCE NO. 23-XX

SPECIFIC USE PERMIT NO. S-2XX

AN ORDINANCE OF THE CITY COUNCIL OF THE CITY OF ROCKWALL, TEXAS, AMENDING PLANNED DEVELOPMENT DISTRICT 88 (PD-88) [ORDINANCE NO. 19-26] AND THE UNIFIED DEVELOPMENT CODE (UDC) [ORDINANCE NO. 20-02] OF THE CITY OF ROCKWALL, ROCKWALL COUNTY, TEXAS, AS PREVIOUSLY AMENDED, SO AS TO GRANT A SPECIFIC USE PERMIT (SUP) FOR A DETACHED GARAGE ON A THREE (3) ACRE PARCEL OF LAND, IDENTIFIED AS LOT 19, BLOCK A, N ORTHGATE ADDITION, CITY OF ROCKWALL, ROCKWALL COUNTY, TEXAS, AND MORE SPECIFICALLY DESCRIBED AND DEPICTED IN EXHIBIT 'A' OF THIS ORDINANCE; PROVIDING FOR SPECIAL CONDITIONS; PROVIDING FOR A PENALTY OF FINE NOT TO EXCEED THE SUM OF TWO THOUSAND DOLLARS (\$2,000.00) FOR EACH OFFENSE; PROVIDING FOR Α SEVERABILITY CLAUSE; PROVIDING FOR A REPEALER CLAUSE; **PROVIDING FOR AN EFFECTIVE DATE.**

WHEREAS, the City has received a request from Matthew Benedetto for the approval of a <u>Specific</u> <u>Use Permit (SUP)</u> for a Detached Garage on a three (3) acre parcel of land identified as Lot 19, Block A, Northgate Addition, City of Rockwall, Rockwall County, Texas, zoned Planned Development District 88 (PD-88) for Single-Family 1 (SF-1) District land uses, addressed as 835 Clem Road, and being more specifically described and depicted in *Exhibit 'A'* of this ordinance, which herein after shall be referred to as the *Subject Property* and incorporated by reference herein; and

WHEREAS, the Planning and Zoning Commission of the City of Rockwall and the governing body of the City of Rockwall, in compliance with the laws of the State of Texas and the ordinances of the City of Rockwall, have given the requisite notices by publication and otherwise, and have held public hearings and afforded a full and fair hearing to all property owners generally, and to all persons interested in and situated in the affected area and in the vicinity thereof, the governing body in the exercise of its legislative discretion has concluded that Planned Development District 88 (PD-88) [Ordinance No. 19-26] and the Unified Development Code (UDC) [Ordinance No. 20-02] of the City of Rockwall should be amended as follows:

NOW, THEREFORE, BE IT ORDAINED by the City Council of the City of Rockwall, Texas;

SECTION 1. That the Unified Development Code (UDC) [Ordinance No. 20-02] of the City of Rockwall, as heretofore amended, be and the same is hereby amended so as to grant a Specific Use Permit (SUP) for a Detached Garage to allow for the construction of an Accessory Building in accordance with Article 04, Permissible Uses, of the Unified Development Code (UDC) [Ordinance No. 20-02] on the Subject Property; and,

SECTION 2. That the Specific Use Permit (SUP) shall be subject to the requirements set forth in Planned Development District 88 (PD-88) [*Ordinance No. 19-26*] and Subsection 03.01, *General Residential District Standards*; Subsection 03.06, *Single-Family 1 (SF-1) District*; and Subsection 07.04, *Accessory Structure Development Standards*, of Article 05, *District*

Development Standards, of the Unified Development Code (UDC) [Ordinance No. 20-02] -- as heretofore amended and may be amended in the future -- and with the following conditions:

2.1 OPERATIONAL CONDITIONS

The following conditions pertain to the construction of a *Detached Garage* on the *Subject Property* and conformance to these operational conditions is required for continued operation:

- (1) The development of a *Detached Garage* on the *Subject Property* shall generally conform to the <u>Site Plan</u> as depicted in *Exhibit* 'B' of this ordinance.
- (2) The construction of a *Detached Garage* on the *Subject Property* shall generally conform to the *Building Elevations* depicted in *Exhibit* 'C' of this ordinance.
- (3) The Detached Garage shall not exceed a maximum size of 2,250 SF.
- (4) The Detached Garage shall include a paved driveway to the structure.
- (5) The maximum height of the *Detached Garage* shall not exceed a total height of 18-feet as measured to midpoint of the pitched roof.
- (6) The *Detached Garage* shall not be sold or conveyed separately from the single-family home without meeting the requirements of the zoning district and subdivision ordinance.

2.2 COMPLIANCE

Approval of this ordinance in accordance with Subsection 02.02, *Specific Use Permits (SUP)* of Article 11, *Development Applications and Review Procedures*, of the Unified Development Code (UDC) will require the *Subject Property* to comply with the following:

(1) Upon obtaining a Building Permit, should the contractor or property owner operating under the guidelines of this ordinance fail to meet the minimum operational requirements set forth herein and outlined in the Unified Development Code (UDC), the City may (after proper notice) initiate proceedings to revoke the Specific Use Permit (SUP) in accordance with Subsection 02.02(F), Revocation, of Article 11, Development Applications and Revision Procedures, of the Unified Development Code (UDC) [Ordinance No. 20-02].

SECTION 3. That the official zoning map of the City be corrected to reflect the changes in zoning described herein.

SECTION 4. That all ordinances of the City of Rockwall in conflict with the provisions of this ordinance be, and the same are hereby repealed to the extent of that conflict.

SECTION 5. Any person, firm, or corporation violating any of the provisions of this ordinance shall be deemed guilty of a misdemeanor and upon conviction shall be punished by a penalty of fine not to exceed the sum of *TWO THOUSAND DOLLARS (\$2,000.00)* for each offence and each and every day such offense shall continue shall be deemed to constitute a separate offense.

SECTION 6. If any section or provision of this ordinance or the application of that section or provision to any person, firm, corporation, situation or circumstance is for any reason judged invalid, the adjudication shall not affect any other section or provision of this ordinance or the application of any other section or provision to any other person, firm, corporation, situation or circumstance, and

the City Council declares that it would have adopted the valid portions and applications of the ordinance without the invalid parts and to this end the provisions of this ordinance shall remain in full force and effect.


SECTION 7. That this ordinance shall take effect immediately from and after its passage.

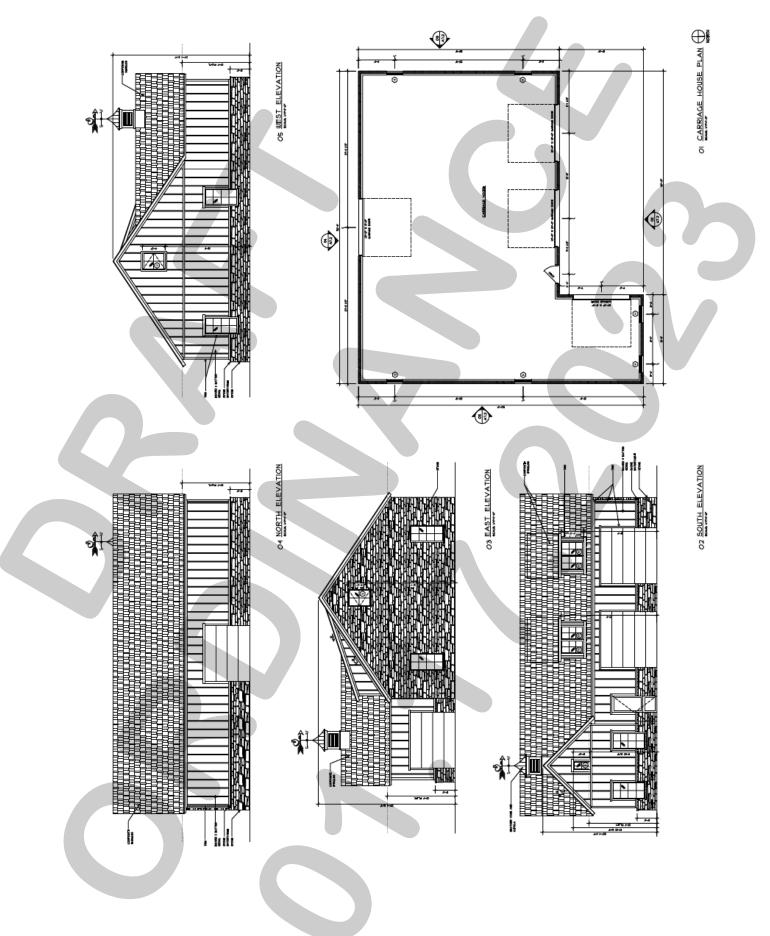
PASSED AND APPROVED BY THE CITY COUNCIL OF THE CITY OF ROCKWALL, TEXAS, THIS THE 6^{TH} DAY OF FEBRUARY, 2023.

	Kevin Fowler, <i>Mayor</i>
ATTEST:	
Kristy Teague, City Secretary	
APPROVED AS TO FORM:	
Frank J. Garza, <i>City Attorney</i>	
1 st Reading: <u>January 17, 2023</u>	
2 nd Reading: <u><i>February</i> 6, 2023</u>	
z Reading. <u><i>Pebruary</i> 0, 2025</u>	

<u>Address</u>: 834 Clem Road <u>Legal Description</u>: Lot 19, Block A, Northgate Addition









MEMORANDUM

TO:	Mary Smith, City Manager
CC:	Honorable Mayor and City Council
FROM:	Ryan Miller, Director of Planning and Zoning
DATE:	January 17, 2023
SUBJECT:	Z2022-057; ZONING CHANGE FROM AGRICULTURAL (AG) DISTRICT TO PLANNED DEVELOPMENT DISTRICT

Attachments Memorandum

Summary/Background Information

Hold a public hearing to discuss and consider a request by Dub Douphrate of Douphrate and Associates, Inc. for the approval of an **ordinance** for a *Zoning Change* from an Agricultural (AG) District to a Planned Development (PD) District for General Retail (GR) District and Single-Family 1 (SF-1) District land uses on a 25.87-acre tract of land identified as parcel of land identified as Tract 14 of the D. Harr Survey, Abstract No. 102, City of Rockwall, Rockwall County, Texas, zoned Agricultural (AG) District, situated within the East SH-66 Overlay (E. SH-66 OV) District, generally located southside of SH-66 east of the intersection of SH-66 and Davis Drive, and take any action necessary **(1st Reading).**

Action Needed

The City Council will need to announce the new public hearing date of February 14, 2023. No further action or motions are required.



CITY OF ROCKWALL CITY COUNCIL MEMORANDUM

PLANNING AND ZONING DEPARTMENT

385 S. GOLIAD STREET • ROCKWALL, TX 75087 PHONE: (972) 771-7745 • EMAIL: PLANNING@ROCKWALL.COM

TO:	Mayor and City Council
DATE:	January 17, 2023
APPLICANT:	Dub Douphrate; Douphrate & Associates, Inc.
CASE NUMBER:	Z2022-057; Zoning Change from Agricultural (AG) District to Planned Development District

On January 10, 2023, the Planning and Zoning Commission held a public hearing on *Case No. Z2022-057*, and approved a motion to continue the public hearing to the February 14, 2023 Planning and Zoning Commission meeting. The purpose of this action was to allow the applicant time to make changes to their concept plan and the proposed Planned Development District ordinance to address concerns raised by the Planning and Zoning Commission during the public hearing. According to Subsection 02.03, *Procedures for Zoning Applications*, of Article 11, *Development Applications and Review Procedures*, of the Unified Development Code (UDC), "(a) public hearing may be continued by the Planning and Zoning Commission or City Council any time after the public hearing has commenced. The continuation of a public hearing shall be to a specific time and date no later than 30-days from the first or most recent public hearing. A continued public hearing shall be presumed to be held in the same location as the initial public hearing, unless a different location is announced. The announcement of a continuation at a public hearing shall be sufficient notice and no additional notice is required." This means the City Council will need to announce the new public hearing date of *February 14, 2023*. No further action or motions are required. Should the City Council have any questions, staff will be available at the *January 17, 2023* City Council Meeting.



MEMORANDUM

TO: Mary Smith, City Manager
CC: Honorable Mayor and City Council
FROM: Ryan Miller, Director of Planning and Zoning
DATE: January 17, 2023
SUBJECT: Z2022-058; PD DEVELOPMENT PLAN FOR THE HARBOR RESIDENCE

Attachments Case Memo Development Applications Location Map HOA Notification Map Neighborhood Notification Email Property Owner Notification Map Property Owner Notification List Public Notice Property Owner Notifications Concept Plan Ordinance No. 22-36 Draft Ordinance

Summary/Background Information

Hold a public hearing to discuss and consider a request by Asher Hamilton on behalf of RIV Properties, Alvin Moton Jr., James Moton, Terra Moton, Debra Heard, Beulah Robertson, Tony Moton, and Kathy Moton for the approval of an **ordinance** for a *PD Development Plan* for a 176-unit condominium building on a 3.59-acre tract of land identified as Lots 1 & 2, Block1; Lots 1, 2, 3, & 4, Block 2; Lots 1, 2, 3, & 4, Block 3; Lots 1, 2, 3, & 4, Block 5; Lots 1 & 2 and a portion of Lots 3 & 4, Block 6; Lots 2, 3, & 4, Block 7; Lots 1 & 2, Block 8; and Lots 1, 2, 3, & 4, Block 9, Moton Addition, City of Rockwall, Rockwall County, Texas, situated within the *Hillside Mixed Use Subdistrict* and the *Horizon/Summer Lee Subdistrict* of Planned Development District 32 (PD-32), generally located at the southwest corner of the intersection of Horizon Road and Summer Lee Drive, and take any action necessary **(1st Reading).**

Action Needed

The City Council is being asked to approve, approve with conditions, or deny the proposed PD Development Plan.



CITY OF ROCKWALL CITY COUNCIL CASE MEMO

PLANNING AND ZONING DEPARTMENT 385 S. GOLIAD STREET • ROCKWALL, TX 75087 PHONE: (972) 771-7745 • EMAIL: PLANNING@ROCKWALL.COM

TO:	Mayor and City Council
DATE:	January 17, 2023
APPLICANT:	Asher Hamilton; RIV Properties, LLC
CASE NUMBER:	Z2022-058; PD Development Plan for the Harbor Residence

SUMMARY

Hold a public hearing to discuss and consider a request by Asher Hamilton on behalf of RIV Properties, Alvin Moton Jr., James Moton, Terra Moton, Debra Heard, Beulah Robertson, Tony Moton, and Kathy Moton for the approval of a PD Development Plan for a 176-unit condominium building on a 3.59-acre tract of land identified as Lots 1 & 2, Block1; Lots 1, 2, 3, & 4, Block 2; Lots 1, 2, 3, & 4, Block 3; Lots 1, 2, 3, & 4, Block 5; Lots 1 & 2 and a portion of Lots 3 & 4, Block 6; Lots 2, 3, & 4, Block 7; Lots 1 & 2, Block 8; and Lots 1, 2, 3, & 4, Block 9, Moton Addition, City of Rockwall, Rockwall County, Texas, situated within the Hillside Mixed Use Subdistrict and the Horizon/Summer Lee Subdistrict of Planned Development District 32 (PD-32), generally located at the southwest corner of the intersection of Horizon Road and Summer Lee Drive, and take any action necessary.

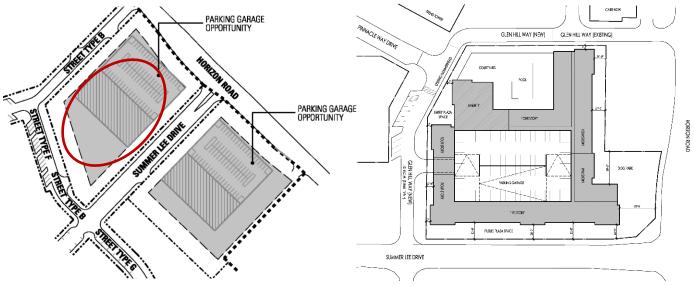
BACKGROUND

The City Council annexed the subject property into the City of Rockwall on November 7, 1960 through the adoption of *Ordinance No.* 60-03. Upon annexation, the subject property was zoned Agricultural (AG) District. On December 7, 1966, the subject property was platted into its current configuration as part of the George Morton Estate Addition. Based on the May 16, 1983 and December 7, 1993 *Historic Zoning Maps*, at some point between these dates portions of the subject property adjacent to Horizon Road [*FM-3097*] were rezoned to General Retail (GR) District. On June 19, 1989, portions of the subject property were also rezoned to Planned Development District 32 (PD-32) [*Ordinance No.* 89-20]. On December 2, 2002, Planned Development District 32 (PD-32), which *-- at the time --* designated the property for General Retail (GR) District land uses. This Planned Development District was again amended on February 4, 2008 by *Ordinance No.* 08-11. This ordinance increased the boundaries of the district, and established a limited set of land uses for the district.

On September 20, 2010, the City Council passed Ordinance No. 10-21, which superseded all previous ordinances associated with Planned Development District 32 (PD-32) and established a concept plan and development standards for an approximate 78.89-acre tract of land that included the subject property. Today, this land is now commonly referred to as *PD-32* or the *Harbor District*. Included within this ordinance was a concept plan that divided the district into ten (10) subdistrict, each of which contained its own set of development and land use standards. In addition, a pool of 1,161 *urban residential units (i.e. condominiums and/or townhomes)* and 49 *single-family residential units (i.e. zero-lot-line or patio homes)* was created. These units could then be allocated to properties within the district by the City Council -- *in accordance with the land use charts in the ordinance* -- on a *first-come-first-serve* basis through an interim zoning step called a *PD Development Plan*. According to Article 10, *Planned Development District Regulations*, of the Unified Development Code (UDC), "(a) *PD Development Plan* constitutes an amendment to the approved *PD Concept Plan* and *PD Ordinance* ... The purposes of a *PD Development Plan* are to allow flexibility in the development process by deferring specification of all development bistrict 32 (*PD-32*)] states that the purpose of a *PD Development Plan* in Planned Development District 32 (*PD-32*) is to ensure that a proposed development meets the intent of the subdistrict and/or to address any waivers required by the development.

On March 7, 2022, the City Council approved a *PD Development Plan* [Ordinance No. 22-10] for the subject property. Under this approval a 176-unit condominium building was permitted to be established on the subject property. Also contained within this approval, was a reconfigured street network changing the alignments of Glen Hill Way and Pinnacle Way (see Figure 1 for

the alignment of these roadways prior to the approval of Ordinance No. 22-10). Specifically, the concept plan contained in Ordinance No. 22-10 showed Glen Hill Way being extended around the proposed building, connecting it to the section of Pinnacle Way adjacent to Trend Tower and the stub of Pinnacle Way of off Horizon Road (see Figure 2).



IN ORDINANCE NO. 10-22 **RED CIRCLE = APPROXIMATE LOCATION OF SUBJECT PROPERTY**

FIGURE 1: HORIZON/SUMMER LEE SUBDISTRICT CONCEPT PLAN CONTAINED FIGURE 2: CONCEPT PLAN APPROVED WITH ORDINANCE NO. 22-10 SHOWING THE UPDATED AND APPROVED ALIGNMENT FOR GLEN HILL WAY AND PINNACLE WAY.

On July 5, 2022, the City Council approved the PD Development Plan [Ordinance No. 22-36] for the subject property. Under this approval the future 176-unit condominium building was permitted to adjust the alignments of Glenn Hill Way and Pinnacle Way. Specifically, the concept plan contained in Ordinance No. 22-36 showed Glenn Hill Way creating a 'T' intersection into Pinnacle Way instead of Pinnacle Way creating a 'T' intersection into Glen Hill Way.

PURPOSE

On December 12, 2022, the applicant -- Asher Hamilton of RIV Properties, LLC -- submitted an application requesting to amend the PD Development Plan approved by Ordinance No. 22-36 to add additional acreage into the proposed 176-unit condominium building and adjusting the building footprint of the proposed structure.

ADJACENT LAND USES AND ACCESS

The subject property is located at the southwest corner of the intersection of Horizon Road and [FM-3097] and Summer Lee Drive. The land uses adjacent to the subject property are as follows:

- Directly north of the subject property is: [1] a 0.915-acre parcel of land (i.e. Lot 4, Block A, Briscoe/Hillcrest Addition) North: with a medical/office building (i.e. CareNow) situated on it, [2] a 2.0617-acre parcel of land (i.e. Lot 6, Block A, Harbor District Addition) with a multi-tenant office building and structured parking garage (i.e. Trend Tower) situated on it, and [3] a 0.45-acre vacant tract of land owned by the City of Rockwall. All of these properties are zoned Planned Development District 32 (PD-32) and are situated within the Summit Office Subdistrict. Beyond this are three (3) vacant tracts of land also situated within the Summit Office Subdistrict of Planned Development District 32 (PD-32). Beyond this is the eastbound frontage road and main lane of E. IH-30.
- Directly south of the subject property is Summer Lee Drive, which is identified as a *Minor Collector* on the City's South: Master Thoroughfare Plan contained in the OURHometown Vision 2040 Comprehensive Plan. Beyond this is: [1] a 2.15-acre parcel of land (i.e. Lot 5, Block A, Harbor Village Addition) with a hotel (i.e. Tru by Hilton) situated on it, and [2] a 2.144-acre parcel of land (i.e. Lot 1, Block A, Harbor Village Addition) with a 228-unit condominium building situated on it. Running in between these properties in Glen Hill Way, which is identified as a *Minor Collector* on the City's Master Thoroughfare Plan contained in the OURHometown Vision 2040 Comprehensive Plan. These

properties are situated within the *Horizon/Summer Lee*, *Interior*, and *Residential Subdistricts* of Planned Development District 32 (PD-32).

- *East*: Directly east of the subject property is Horizon Road, which is identified as a M4U (*i.e. major collector, four [4] lane, undivided roadway*) on the Master Thoroughfare Plan contained in the OURHometown Vision 2040 Comprehensive Plan. Beyond this is a 10.104-acre parcel of land (*i.e. Lot 3 of the Carlisle Plaza Addition*) that is occupied with a portion of an existing commercial retail shopping center (*i.e. Carlisle Plaza*). This property is zoned Commercial (C) District.
- <u>West</u>: Directly west of the subject property is a vacant 6.1978-acre tract of land (*i.e. Tract 41 of the E. Teal Survey, Abstract No. 207*) owned by the City of Rockwall. Adjacent to this tract of land is a 2.0617-acre parcel of land (*i.e. Lot 6, Block A, Harbor District Addition*) with a seven (7) story multi-tenant office building (*i.e. Trend Tower*). Both of these properties are zoned Planned Development District 32 (PD-32) and are situated within the *Summit Office Subdistrict*. Beyond this is Sunset Ridge Drive, which is identified as a *Type 'E'* roadway by Planned development District 32 (PD-32) or a roadway that serves as a primary street frontage for retail, residential and mixed-use developments.

CHARACTERISTICS OF THE REQUEST

The applicant has submitted a concept plan showing a revised building footprint and the additional acreage from what was approved with the PD Development Plan adopted by Ordinance No. 22-36. Specifically, the concept plan contained in Ordinance No. 22-36 shows the parking garage being wrapped by the 176-condominium units, the dog park was to be located along Horizon Road, and the pool/courtyard was to be located along Pinnacle Way. Under the new proposed concept plan -- depicted in Figure 3 --, both the parking garage and the pool/courtyard are wrapped by the condominium units. The dog park was also moved from Horizon Road to Pinnacle way. Staff should note that despite the increased size of the subject property and the change in the building footprint the number of urban residential units for the proposed project has not changed.

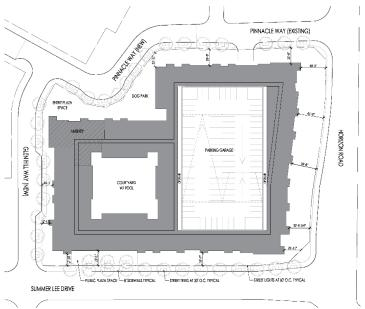


FIGURE 3: PROPOSED CONCEPT PLAN WITH REVISED BUILDING FOOTPRINT

CONFORMANCE WITH PLANNED DEVELOPMENT DISTRICT 32 (PD-32)

According to the Subdistrict Plan contained in Planned Development District 32 (PD-32) [Ordinance No. 17-22] the subject property is partially located within the Hillside Mixed-Use Subdistrict; however, the majority of the subject property is situated within the Horizon/Summer Lee Subdistrict. This subdistrict is also where all of the development is being proposed for the urban residential units or condominiums. The following is a summary of the form-based code requirements for the Horizon/Summer Lee Subdistrict and how the project approved with Ordinance No. 10-22 conforms to these requirements:

TABLE 1: BUILDING PLACEMENT AND PARKING COMPLIANCE FOR THE CONDOMINIUMS IN THE HORIZON/SUMMER LEE SUBDISTRICT

ORDINANCE PROVISIONS	HORIZON/SUMMER LEE SUBDISTRICT	CONFORMANCE TO THE STANDARDS
BUILD-TO-LINE (FROM THE ROW):		
SUMMER LEE DRIVE	30-Feet	X > 11-Feet; APPROVED WITH ORD. 22-36
SETBACK (FROM THE ROW):		
HORIZON ROAD	40-Feet	40-Feet; IN CONFORMANCE
GLEN HILL WAY (STREET TYPE F)	50-Feet	$X \ge 7$; APPROVED WITH ORD. 10-22
GLEN HILL WAY (STREET TYPE B)	30-Feet	7' to 12' 6"; APPROVED WITH ORD. 10-22
BUILDING FORM:	Summer Lee Drive block must have a minimum of 50% of its length defined by the building façade.	~86.97%; IN CONFORMANCE
	Summer Lee Drive minimum façade built to the build-to-line is 45%	47.69%; IN CONFORMANCE

ORDINANCE PROVISIONS	HORIZON/SUMMER LEE SUBDISTRICT	CONFORMANCE TO THE STANDARDS
	Remaining façade must be no less than two (2) feet and no greater than 12-feet from the build-to-line.	Between 3.5' & 5'; IN CONFORMANCE
MAXIMUM LOT COVERAGE	60%	~66%; APPROVED WITH ORD. 22-36
LAND USE:		
GROUND FLOOR	Office, Retail, and Restaurant	Condominiums; APPROVED WITH ORD. 10-22
UPPER FLOORS	Office	Condominiums; APPROVED WITH ORD. 10-22
BUILDING HEIGHT	8-Stories	4-Stories; IN CONFORMANCE
ENCROACHMENTS	5-Feet	No Encroachments Defined; IN CONFORMANCE
SURFACE PARKING:		
SETBACK FROM ROW LINE	Summer Lee Drive and Horizon Road: 30-Feet Street Type 'F' and Street Type 'B': 10-Feet	No Surface Parking Indicated; IN CONFORMANCE
MAXIMUM AMOUNT OF SURFACE PARKING	20%	0%; IN CONFORMANCE
MAXIMUM NUMBER OF DRIVEWAYS	Summer Lee Drive: 2; Horizon Road: 0; Street Type 'F' and Street Type 'B': 1	1 on Glen Hill Way (Street Type 'F'); IN CONFORMANCE

Staff should note, that the applicant's current request does not change the conformance of the concept plan to the standards listed above; however, it does require the *PD Development Plan* to be amended. According to Planned Development District 32 (PD-32) [*Ordinance No. 17-22*], "(a) development plan shall be required if a proposed development within any *Sub-District* that does not meet the intent of the *PD Concept Plan* or the *Sub-District Plan*, or requires waivers not provided by *Section 9.3* of this ordinance." This section of the ordinance states "(i)n order to provide flexibility and create high quality projects, an applicant for development within the *PD District* [*PD-32*] may request a waiver of the following *District* or *Subdistrict* standards: (1) Building Placement Requirements, (2) Landscape Standards, (3) Parking Requirements, (4) Parking Garage Design Standards, and (5) Increased Building Height in any Subdistrict."

In evaluating a request for a waiver as part of a *PD Development Plan* the Planning and Zoning Commission and City Council are asked to consider if the request: "(a) Meets the general intent of the *PD District* or *Sub-District* that the property is located; and, (b) Will result in an improved project which will be an attractive contribution to the *PD District* or *Sub-District*; and (c) Will not prevent the implementation of the intent of this *PD District*." In this case, the applicant's request does not appear to change the intent of the *Sub-District* as approved by the City Council by *Ordinance No. 10-22*, or prevent the implementation of the intent of this *PD Development Plan* is a discretionary decision for the City Council pending a recommendation from the Planning and Zoning Commission.

INFRASTRUCTURE

Based on the applicant's concept plan and the proposed density approved with *Ordinance No. 22-10*, the following infrastructure is required to be constructed to provide adequate public services for the proposed development:

- (1) <u>Roadways</u>. The applicant will be responsible for the construction of portions of Glen Hill Way and Pinnacle Way. Specifically, the applicant will be required to [1] build a 28-foot *face-to-face* concrete street from Summer Lee Drive to the proposed 'T' intersection of Glen Hill Way and Pinnacle Way, and [2] build a 28-foot *face-to-face* concrete street from the stub of Pinnacle Way adjacent to Trend Tower to the stub of Pinnacle Way off of Horizon Road [*FM-3097*]. A Streetscape Plan showing the sidewalks and pedestrian areas will be required to be submitted with site plan. In addition, the applicant will be required to update the Traffic Impact Analysis (TIA) for the Harbor District per the City Council's direction from the November 5, 2018 City Council meeting.
- (2) <u>Wastewater and Water</u>. An infrastructure study will be required to determine the necessary improvements needed to sufficiently serve the subject property. Staff recommends that this infrastructure study be initiated prior to the submission of a site plan. In addition, a minimum of a 12-inch waterline shall be installed and looped through Glen Hill Way Drive.
- (3) <u>Drainage</u>. The applicant shall be required to pay a stormwater pro-rata fee of \$7,226.59 per acre.

NOTIFICATIONS

On December 14, 2022, staff mailed 37 notices to property owners and occupants within 500-feet of the subject property. Staff also notified the Lakeside Village and Lago Vista Homeowner's Associations (HOAs), which were the only HOAs within 1,500-feet of the subject property participating in the Neighborhood Notification Program. Additionally, staff posted a sign on the subject property, and advertised the public hearings in the Rockwall Herald Banner as required by the Unified Development Code (UDC). At the time this report was drafted, staff had received one (1) notice in favor and two (2) notices in opposition to the applicant's request.

CONDITIONS OF APPROVAL

If the City Council chooses to approve the applicant's request for a <u>PD Development Plan</u>, staff would propose the following conditions of approval:

- (1) The applicant shall be responsible for maintaining compliance with the concept plan and development standards contained in the <u>PD Development Plan</u> ordinance.
- (2) The applicant shall provide a Streetscape Plan for the proposed plazas and open spaces indicated along Summer Lee Drive and Glen Hill Way at the time of site plan. These plans shall be reviewed by the Parks and Recreation Department and the Planning and Zoning Department, and any recommendations shall be forwarded on to the Planning and Zoning Commission for their consideration along with the site plan.
- (3) Any construction resulting from the approval of this <u>PD Development Plan</u> shall conform to the requirements set forth by the Unified Development Code (UDC), the International Building Code (IBC), the Rockwall Municipal Code of Ordinances, city adopted engineering and fire codes and with all other applicable regulatory requirements administered and/or enforced by the state and federal government.

PLANNING AND ZONING COMMISSION

On January 10, 2023, the Planning and Zoning Commission approved a motion to approve the PD Development Plan by a vote of 5-0, with Commissioner Hustings absent and Commissioner Womble abstaining.

	City of Rockv	Zoning Department	IION PL <u>NC</u> CI SIO DIF	<u>TE:</u> THE AP Y UNTIL TH NED BELO	ONING CASE NO. PLICATION IS NOT CONSI E PLANNING DIRECTOR A N. PLANNING:	DERED ACCEPTED BY THE ND CITY ENGINEER HAVE
PLEASE CHECK THE	APPROPRIATE BOX BEI	OW TO INDICATE THE TYPE OF I	DEVELOPMENT R	EQUEST (S	SELECT ONLY ONE BOX	(]:
PLATTING APPLICATION FEES: MASTER PLAT (\$100.00 + \$15.00 ACRE) 1 PRELIMINARY PLAT (\$200.00 + \$15.00 ACRE) 1 FINAL PLAT (\$300.00 + \$20.00 ACRE) 1 REPLAT (\$300.00 + \$20.00 ACRE) 1 AMENDING OR MINOR PLAT (\$150.00) PLAT REINSTATEMENT REQUEST (\$100.00)			D SPECIFIC PD DEVEL OTHER APPL TREE REM	HANGE (\$2 JSE PERM DPMENT P CATION F OVAL (\$75	00.00 + \$15.00 ACRE) ¹ IT (\$200.00 + \$15.00 ACI LANS (\$200.00 + \$15.00 EES:	AĆRE) ¹
SITE PLAN APPLICATION FEES: SITE PLAN (\$250.00 + \$20.00 ACRE) ¹ AMENDED SITE PLAN/ELEVATIONS/LANDSCAPING PLAN (\$100.00) NOTES: NO				, ROUND UP TO ONE (1) ACRE. EE FOR ANY REQUEST THAT		
PROPERTY INFO	ORMATION [PLEASE	PRINTI	10 11			<u></u>
ADDRESS Property ID Legal Description 19924 MOTON, BLOCK 2, LOT 1,2,3 &4, FRONTAGE 19930 MOTON, BLOCK 7, LOT 2,3 & 4 19925 MOTON, BLOCK 3, LOT 1,2,3 &4 19932 MOTON, BLOCK 7, LOT 2,3 & 4 19926 MOTON, BLOCK 2, LOT 1,2,3 &4, FRONTAGE 19930 MOTON, BLOCK 9, LOT 1,2,3 & 4 19926 MOTON, BLOCK 2, LOT 1,2,3 &4, FRONTAGE 19930 MOTON, BLOCK 6, LOT 1 & PT OF LOT 4, (REMAINDER OF LOT 4 IS IN THE ROAD) 19927 MOTON, BLOCK 5, LOT 1,2,3 &4 83086 MOTON, BLOCK 6, LOT 2 & PT OF LOT 3, (REMAINDER OF LOT 3 IS IN THE ROAD)						
				CRO, LOT I	α 2	
CURRENT ZONING		IG INFORMATION [PLEASE F			veloped	
			CURRENT US			
PROPOSED ZONIN	G PD-32		PROPOSED US	E Condo	ominium	
ACREAG	E 2.84	LOTS [CURRENT]	N/A		LOTS [PROPOSED]	N/A
REGARD TO ITS	<u>D PLATS</u> : BY CHECKING T APPROVAL PROCESS, AN DENIAL OF YOUR CASE.	THIS BOX YOU ACKNOWLEDGE THA D FAILURE TO ADDRESS ANY OF ST/	T DUE TO THE PAS AFF'S COMMENTS I	SAGE OF <u>I</u> BY THE DAT	<u>HB3167</u> THE CITY NO LOI E PROVIDED ON THE DEV	NGER HAS FLEXIBILITY WITH /ELOPMENT CALENDAR WILL
OWNER/APPLIC	ANT/AGENT INFO	RMATION [PLEASE PRINT/CHEC	K THE PRIMARY CO	NTACT/ORI	GINAL SIGNATURES ARE	REQUIRED]
	RIV Rockwall LLC		APPLICANT	101000000000000000000000000000000000000	Rockwall LLC	
CONTACT PERSON	Asher Hamilton	CC	ONTACT PERSON	Ash	er Hamilton	
ADDRESS	PO Box 192054		ADDRESS	PO	Box 192054	
CITY, STATE & ZIP	Dallas, TX 75219	C	CITY, STATE & ZIP	Dal	as, TX 75219	
PHONE	(214) 908-4684		PHONE		4) 908-4684	
E-MAIL	ahamilton@realtyinvestm	ients.com	E-MAIL		milton@realtyinvestment	s.com
NOTARY VERIFI	CATION [REQUIRED]		$\Lambda \downarrow 1$.11		

NOTARY VERIFICATION [REQUIRED]

BEFORE ME, THE UNDERSIGNED AUTHORITY, ON THIS DAY PERSONALLY APPEARED <u>HSNO</u> STATED THE INFORMATION ON THIS APPLICATION TO BE TRUE AND CERTIFIED THE FOLLOWING:	1-tami/boy	[OWNER] THE UNDERSIGNED,	NHO

"I HEREBY CERTIFY THAT I AM THE OWNER FOR THE PURPOSE OF THIS APPLICATION; ALL INFORMATION SUBMITTED HE	REIN IS TRUE AND CORRECT: AND T	THE APPLICATION FEF OF
\$, TO COVER THE COST OF THIS APPLICATION, HAS BEEN PAID TO THE CITY OF RULE	OCK - ON THIS THE OWNER	DAY OF
	LL (PERSAUSTINE)	PROVIDE
INFORMATION CONTAINED WITHIN THIS APPLICATION TO THE PUBLIC. THE CITY IS ALSO AUTHORIZED AND PERI	MIT) OF THE DUCE NATION	RHAHTEDON RMATION
SUBMITTED IN CONJUNCTION WITH THIS APPLICATION, IF SUCH REPRODUCTION IS ASSOCIATED OR IN RESPONSE TO A	REC PUBLIC INSTANDADION	TEXAS.
i him	ID# 13388	637-5-
GIVEN UNDER MY HAND AND SEAL OF OFFICE ON THIS THE 12 DAY OF December 2022	My Comm, Exp, A	Houst 7, 2010
OWNER'S SIGNATURE		
NOTARY PUBLIC IN AND FOR THE STATE OF TEXAS	MY COMMISSION EXPIRES	08/01/2026

 IND FOR THE STATE OF TEXAS
 Image: Comparison of the state of th

				USE ONLY			
	DEVELOPMENT APPLICA	ATION	0.0000000000000000000000000000000000000	ING & ZONING CASE NO			
	City of Rockwall			THE APPLICATION IS NO			
	Planning and Zoning Department		10 200 000 0000	NTIL THE PLANNING DIRI D BELOW.	ECTOR AN	D CITY ENGINEER	HAVE
1 m	385 S. Goliad Street		DIRECT	FOR OF PLANNING:			
	Rockwall, Texas 75087		CITY E	NGINEER:			
PLEASE CHECK THE AP	PROPRIATE BOX BELOW TO INDICATE THE TYPE C	F DEVELOPME	NT REQU	JEST [SELECT ONLY C	ONE BOX]		
PLATTING APPLICA			ومتكريمة كريدية والمكان	ATION FEES:			
	100.00 + \$15.00 ACRE) 1			IGE (\$200.00 + \$15.00 /		T \ 4.8 0	
☐ PRELIMINARY PL ☐ FINAL PLAT (\$300	AT (\$200.00 + \$15.00 ACRE)1 00 + \$20.00 ACRE)1			E PERMIT (\$200.00 + \$1 MENT PLANS (\$200.00			
REPLAT (\$300.00		OTHER	APPLICA	TION FEES:			
	NOR PLAT (\$150.00) MENT REQUEST (\$100.00)			AL (\$75.00)		(\$100.00) 2	
		NOTES:	ANCE RE	QUEST/SPECIAL EXCE	EPTIONS	(\$100.00)*	
SITE PLAN APPLICA		PER ACRE	AMOUNT. F	E FEE, PLEASE USE THE EXAC OR REQUESTS ON LESS THAN	ONE ACRE.	ROUND UP TO ONE (1)	ACRE
AMENDED SITE P	LAN/ELEVATIONS/LANDSCAPING PLAN (\$100.00)	INVOLVES		LL BE ADDED TO THE APPL TION WITHOUT OR NOT IN C			
		PERMIT.					
PROPERTY INFOR	RMATION [PLEASE PRINT]						
ADDRESS	19920 MOTON, BLOCK 1, LOT 1, FRO	ONTAGE					
SUBDIVISION	19921 MOTON, BLOCK 1, LOT 2, FRO	ONTAGE		LOT		BLOCK	
GENERAL LOCATION							
ZONING, SITE PLA	AN AND PLATTING INFORMATION [PLEAS	SE PRINT]					
CURRENT ZONING	PD-32	CURREI	VT USE	Undeveloped			
PROPOSED ZONING	PD-32	PROPOSI	ED USE	Condominium			
ACREAGE	,22 LOTS [CURRENT] N/A		LOTS [PRO	POSED]	N/A	
REGARD TO ITS AF	PLATS: BY CHECKING THIS BOX YOU ACKNOWLEDGE T PROVAL PROCESS. AND FAILURE TO ADDRESS ANY OF NIAL OF YOUR CASE.	THAT DUE TO TH STAFF'S COMM	HE PASSA ENTS BY	GE OF <u>HB3167</u> THE CIT THE DATE PROVIDED ON	Y NO LON I THE DEV	GER HAS FLEXIBII ELOPMENT CALEN	LITY WITH IDAR WILL
OWNER/APPLICA	NT/AGENT INFORMATION (PLEASE PRINT/C)	HECK THE PRIM	RY CONT	ACT/ORIGINAL SIGNATU	IRES ARE	REQUIRED]	
	Alvin Moton Jr., James Moton, Terra Moton, Debra Heard, Beulah Robertson, Tony Moton, Kathy Moton	APPL		-RIV Properties LLC	RIV	Rockwall LI	LC
CONTACT PERSON	David Stubblefield	CONTACT PE	RSON	Asher Hamilton			
ADDRESS	709B W Rusk St #520	ADE	RESS	PO Box 192054			

CITY, STATE & ZIP	Rockwall, TX 75087	CITY, STATE & ZIP	Dallas, TX 75219
PHONE	(972) 772-0100	PHONE	(214) 908-4684
E-MAIL	david@davidstubblefield.com	E-MAIL	ahamilton@realtyinvestments.com

BEFORE ME, THE UNDERSIGNED AUTHORITY, ON THIS DAY PERSONALLY APPEARED TONY CUTTIS MOTON [OWNER] THE UNDERSIGNED, WHO STATED THE INFORMATION ON THIS APPLICATION TO BE TRUE AND CERTIFIED THE FOLLOWING:

GIVEN UNDER MY HAND AND SEAL OF OFFICE ON THIS THE 5th DAY OF DECEMBER 20 22	JACKIE ERVIN Notary ID #1955986 My Commission Expires
NOTARY PUBLIC IN AND FOR THE STATE OF TEXAS Jachie Erun	MX COMMISSION EXPIRES 65 23-2025
DEVELOPMENT APPLICATION	Mille, 1X 75027 * (Pr. (972) 774 774 8 4 (

	DEVELOPMENT APPLICA City of Rockwall Planning and Zoning Department 385 S. Goliad Street Rockwall, Texas 75087	NTION PL NC CI SI DI CI	TAFF USE ONLY ANNING & ZONING CASE NO. DTE: THE APPLICATION IS NOT CONS TY UNTIL THE PLANNING DIRECTOR GNED BELOW. RECTOR OF PLANNING: TY ENGINEER:	AND CITY ENGINEER HAVE
PLATTING APPLICA MASTER PLAT (\$ PRELIMINARY P FINAL PLAT (\$300 REPLAT (\$300.00 AMENDING OR M PLAT REINSTAT SITE PLAN APPLICA SITE PLAN (\$250	\$100.00 + \$15.00 ACRE) ¹ LAT (\$200.00 + \$15.00 ACRE) ¹ 0.00 + \$20.00 ACRE) ¹ D + \$20.00 ACRE) ¹ MINOR PLAT (\$150.00) EMENT REQUEST (\$100.00)	ZONING APP ZONING C SPECIFIC Z PD DEVEL OTHER APPL TREE REM VARIANCE NOTES: NIN DETERMINING PER ACRE AMOUN S A \$1,000.00 FE	PEQUEST [SELECT ONLY ONE BO LICATION FEES: HANGE (\$200.00 + \$15.00 ACRE) USE PERMIT (\$200.00 + \$15.00 A OPMENT PLANS (\$200.00 + \$15.0 ICATION FEES: MOVAL (\$75.00) E REQUEST/SPECIAL EXCEPTION IS THE FEE, PLEASE USE THE EXACT ACRE INT. FOR REQUESTS ON LESS THAN ONE ACI E WILL BE ADDED TO THE APPLICATION RUCTION WITHOUT OR NOT IN COMPLIAN	1 CRE) 1 & 2 00 ACRE) 1 NS (\$100.00) 2 AGE WHEN MULTIPLYING BY THE RE, ROUND UP TO ONE (1) ACRE FEE FOR ANY REQUEST THAT
PROPERTY INFO ADDRESS SUBDIVISION GENERAL LOCATION	19921 MOTON, BLOCK 1, LOT 2, FRC		LOT	BLOCK
CURRENT ZONING	PD-32	CURRENT US	SE Condominium	51 A.V.A
ACREAGE ,22 LOTS [CURRENT] N/A LOTS [PROPOSED] N/A SITE PLANS AND PLATS: BY CHECKING THIS BOX YOU ACKNOWLEDGE THAT DUE TO THE PASSAGE OF <u>HB3167</u> THE CITY NO LONGER HAS FLEXIBILITY WITH REGARD TO ITS APPROVAL PROCESS. AND FAILURE TO ADDRESS ANY OF STAFF'S COMMENTS BY THE DATE PROVIDED ON THE DEVELOPMENT CALENDAR WILL RESULT IN THE DENIAL OF YOUR CASE.				
OWNER/APPLICA © OWNER CONTACT PERSON ADDRESS	ANT/AGENT INFORMATION [PLEASE PRINT/CH Alvin Moton Jr., James Moton, Terra Moton, Debra Heard, Beulah Robertson, Tony Moton, Kathy Moton David Stubblefield 709B W Rusk St #520	ECK THE PRIMARY C APPLICAN CONTACT PERSON ADDRESS	RIV Properties LLC RIV Asher Hamilton	REREQUIRED] Rochwall LLC

CITY, STATE & ZIP	Rockwall, TX 75087	CITY, STATE & ZIP	Dallas, TX 75219
PHONE	(972) 772-0100	PHONE	(214) 908-4684
E-MAIL	david@davidstubblefield.com	E-MAIL	ahamilton@realtyinvestments.com

NOTARY VERIFICATION [REQUIRED]

NOTARY VERIFICATION [REQUIRED]	11.11	0	ALI			
NOTARY VERIFICATION (REQUIRED) BEFORE ME, THE UNDERSIGNED AUTHORITY, ON THIS DAY PERSONALLY APPEARED	Kathy	HUU	Moron	[OWNER] THE	UNDERSIGNED,	WHO
STATED THE INFORMATION ON THIS APPLICATION TO BE TRUE AND CERTIFIED THE F	OLLOWING!					

"I HEREBY CERTIFY THAT I AM THE OWNER FOR THE PURPOSE OF THIS APPLICATION; ALL INFORMATION SUBMITTED HEI	REIN IS TRUE AND CORRECT; AND THE APPLICATION FEE OF
\$, TO COVER THE COST OF THIS APPLICATION, HAS BEEN PAID TO THE CITY OF RC	
December 2072-BY SIGNING THIS APPLICATION, I AGREE THAT THE CITY OF ROCKWAL	
INFORMATION CONTAINED WITHIN THIS APPLICATION TO THE PUBLIC. THE CITY IS ALSO AUTHORIZED AND PERM	MITED TO REPRODUCE ANY COBYRIGHTED INFORMATION
SUBMITTED IN CONJUNCTION WITH THIS APPLICATION. IF SUCH REPRODUCTION IS ASSOCIATED OR IN RESPONSE TO A F	ADESTY LLALADJECT
GIVEN UNDER MY HAND AND SEAL OF OFFICE ON THIS THE 5th Day OF December 20.22	My Commission Expires May 23, 2025
OWNER'S SIGNATURE Rathy a Moton)
NOTARY PUBLIC IN AND FOR THE STATE OF TEXA Jackie Erin	MY COMMISSION EXPIRES 05 33-2025
DEVELOPMENT APPLICATION	VALL, 1X 75087 - [2] [772] 771 775

	DEV	ELOPMENT APPLIC	ATI	ON PLAN	NING & ZONING CASE NO			
	City of	Rockwall		NOTE	: THE APPLICATION IS NO	T CONSID	ERED ACCEPTED B	Y THE
Kind		ng and Zoning Department		CITY	UNTIL THE PLANNING DIR ED BELOW			
1 mil		Goliad Street		10010.000	CTOR OF PLANNING:			
		all, Texas 75087						
	1.001.00			CITY	ENGINEER:			
PLEASE CHECK THE A	PPROPRIATI	E BOX BELOW TO INDICATE THE TYPE	OFDE	ELOPMENT REC	QUEST [SELECT ONLY	ONE BOX		
PLATTING APPLICA	TION FEES:			ZONING APPLIC	ATION FEES:			
MASTER PLAT (\$					NGE (\$200.00 + \$15.00			
PRELIMINARY PL FINAL PLAT (\$30)					E PERMIT (\$200.00 + \$ MENT PLANS (\$200.00			
REPLAT (\$300.00				OTHER APPLIC		• 010.007		
				TREE REMO	VAL (\$75.00)			
D PLAT REINSTATE	EMENT REQ	UEST (\$100.00)			EQUEST/SPECIAL EXC	EPTIONS	(\$100.00) ²	
SITE PLAN APPLICA					HE FEE, PLEASE USE THE EXA			
SITE PLAN (\$250		ACRE) 1 TIONS/LANDSCAPING PLAN (\$100.00)		A \$1,000.00 FEE V	FOR REQUESTS ON LESS THAN VILL BE ADDED TO THE APP	LICATION FE	E FOR ANY REQUEST	THAT
				INVOLVES CONSTRU PERMIT	CTION WITHOUT OR NOT IN C	OMPLIANCE	TO AN APPROVED BU	LDING
PROPERTY INFO	RMATION	[PLEASE PRINT]						
ADDRESS	19920	MOTON, BLOCK 1, LOT 1, FF	RONT	AGE				
SUBDIVISION	19921	MOTON, BLOCK 1, LOT 2, FF		AGE	LOT		BLOCK	
GENERAL LOCATION								
ZONING, SITE PL	AN AND I	PLATTING INFORMATION [PLE	ASE PRI	NT]				
CURRENT ZONING	PD-32			CURRENT USE	Undeveloped			
PROPOSED ZONING	PD-32		F	PROPOSED USE	Condominium			
ACREAGE	,1 2	LOTS (CURRE	NT]	N/A	LOTS [PRO	POSED]	N/A	
SITE PLANS AND	DI ATS: DV C	HECKING THIS BOX YOU ACKNOWLEDGE	ТНАТ П	UE TO THE PASS	AGE OF HR3167 THE CIT	YNOLON	GER HAS ELEXIBIL	ITY WITH
REGARD TO ITS A	PPROVAL PR	OCESS. AND FAILURE TO ADDRESS ANY C	OF STAFF	S COMMENTS BY	THE DATE PROVIDED OF	THE DEV	ELOPMENT CALEN	DAR WILL
RESULT IN THE DE								
	Alvin Motor	VT INFORMATION [PLEASE PRINT/ Jr., James Moton, Terra Moton, Debra				JRES ARE	Required] Rockwall	LC
🛛 OWNER		ah Robertson, Tony Moton, Kathy Moton		APPLICANT	RIV Properties LLC	KIV	KOC ILWAN I	
CONTACT PERSON	David Stubb	lefield	CON	TACT PERSON	Asher Hamilton			
ADDRESS	709B W Ru	sk St #520		ADDRESS	PO Box 192054			

CITY, STATE & ZIP	Rockwall, TX 75087	CITY, STATE & ZIP	Dallas, TX 75219
PHONE	(972) 772-0100	PHONE	(214) 908-4684
E-MAIL	david@davidstubblefield.com	E-MAIL	ahamilton@realtyinvestments.com

NOTARY VERIFICATION (REQUIRED) BEFORE ME, THE UNDERSIGNED AUTHORITY, ON THIS DAY PERSONALLY APPEARED TETYA, DENISE Moton [OWNER] THE UNDERSIGNED, WHO STATED THE INFORMATION ON THIS APPLICATION TO BE TRUE AND CERTIFIED THE FOLLOWING:

given under my hand and seal of office on this the 541 day of December 20.22 owner's signature	JACKIE ERVIN Notary ID #1955986 My Commission Expires May 23_2025
NOTARY PUBLIC IN AND FOR THE STATE OF TEXAS AChie Trem	MY COMMISSION EXPIRES 05 39 2025 49
DEVELOPMENT APPLICATION	MI, TX 25062 * (214972) 221 2200

	City of Planni 385 S.	ELOPMENT APPLICA Rockwall ng and Zoning Department Goliad Street all, Texas 75087	TION	PLANI NOTE: CITY U SIGNE DIREC	F USE ONLY NING & ZONING CASE NO. THE APPLICATION IS NOT CON UNTIL THE PLANNING DIRECTO D BELOW TOR OF PLANNING: ENGINEER:		
PLEASE CHECK THE AP	PROPRIATI	E BOX BELOW TO INDICATE THE TYPE OF	DEVELOPME	NT REQ	UEST [SELECT ONLY ONE B	10X]:	-
PLATTING APPLICATION FEES: ZONING APPLICATION FEES: MASTER PLAT (\$100.00 + \$15.00 ACRE) 1 ZONING CHANGE (\$200.00 + \$15.00 ACRE) 1 PRELIMINARY PLAT (\$200.00 + \$15.00 ACRE) 1 SPECIFIC USE PERMIT (\$200.00 + \$15.00 ACRE) 1*2 FINAL PLAT (\$300.00 + \$20.00 ACRE) 1 PD DEVELOPMENT PLANS (\$200.00 + \$15.00 ACRE) 1*2 REPLAT (\$300.00 + \$20.00 ACRE) 1 PD DEVELOPMENT PLANS (\$200.00 + \$15.00 ACRE) 1*2 AMENDING OR MINOR PLAT (\$150.00) TREE REMOVAL (\$75.00) PLAT REINSTATEMENT REQUEST (\$100.00) VARIANCE REQUEST/SPECIAL EXCEPTIONS (\$100.00) 2					ÁCRE) 182 .00 ACRE) 1		
SITE PLAN APPLICA	00 + \$20.00		PER ACRE / ?: A \$1,000	MOUNT F	E FEE, PLEASE USE THE EXACT ACR OR REQUESTS ON LESS THAN ONE A ILL BE ADDED TO THE APPLICATIO TION WITHOUT OR NOT IN COMPLIA	CRE, ROUND UP TO ONE (1) ACRE. IN FEE FOR ANY REQUEST THAT	
PROPERTY INFOR	MATION	[PLEASE PRINT]					-
ADDRESS	19920	MOTON, BLOCK 1, LOT 1, FROM	NTAGE				
SUBDIVISION	19921	MOTON, BLOCK 1, LOT 2, FROM	NTAGE		LOT	BLOCK	
GENERAL LOCATION							
ZONING, SITE PLA		PLATTING INFORMATION (PLEASE	PRINT				
CURRENT ZONING	PD-32		CURREN	IT USE	Undeveloped		
PROPOSED ZONING	PD-32		PROPOSE	ED USE	Condominium		
ACREAGE	, 32	LOTS [CURRENT]	N/A		LOTS [PROPOSE	D] N/A	
	PROVAL PROVAL PROVINCE						

OWNER/APPLICANT/AGENT INFORMATION [PLEASE PRINT/CHECK THE PRIMARY CONTACT/ORIGINAL SIGNATURES ARE REQUIRED]

🖾 OWNER	Alvin Moton Jr., James Moton, Terra Moton, Debra Heard, Beulah Robertson, Tony Moton, Kathy Moton	APPLICANT	RIV Properties LLG RIV Proporties LLG RIV Rockwall LLC
CONTACT PERSON	David Stubblefield	CONTACT PERSON	Asher Hamilton
ADDRESS	709B W Rusk St #520	ADDRESS	PO Box 192054
CITY, STATE & ZIP	Rockwall, TX 75087	CITY, STATE & ZIP	Dallas, TX 75219
PHONE	(972) 772-0100	PHONE	(214) 908-4684
E-MAIL	david@davidstubblefield.com	E-MAIL	ahamilton@realtyinvestments.com

NOTARY VERIFICATION (REQUIRED) BEFORE ME, THE UNDERSIGNED AUTHORITY, ON THIS DAY PERSONALLY APPEARED Debra Lynn Heard [OWNER] THE UNDERSIGNED, WHO STATED THE INFORMATION ON THIS APPLICATION TO BE TRUE AND CERTIFIED THE FOLLOWING:

"I HEREBY CERTIFY THAT I AM THE OWNER FOR THE PURPOSE OF THIS APPLICATION, ALL INFORMATION SUBMITTED HEREIN IS TRUE AND CORRECT: AND THE APPLICATION FEE OF
S TO COVER THE COST OF THIS APPLICATION, HAS BEEN PAID TO THE CITY OF ROCKWALL ON THIS THE DAY OF
December 20 22, BY SIGNING THIS APPLICATION, I AGREE THAT THE CITY OF ROCKWALL (I.E. "CITY") IS AUTHORIZED AND PERMITTED TO PROVIDE
INFORMATION CONTAINED WITHIN THIS APPLICATION TO THE PUBLIC. THE CITY IS ALSO AUTHORIZED AND PERMITTED TO REPRODUCE AND CONVENTED IN ARMATION
SUBMITTED IN CONJUNCTION WITH THIS APPLICATION, IF SUCH REPRODUCTION IS ASSOCIATED OR IN RESPONSE TO A REQUEST FOR PUBLIC INFORMATION REVIN
GIVEN UNDER MY HAND AND SEAL OF OFFICE ON THIS THE 5th DAY OF December 20.22 OWNER'S SIGNATURE Colore Roman & December 20.22 OWNER'S SIGNATURE Colore Roman & December 20.22
NOTARY PUBLIC IN AND FOR THE STATE OF TEXAS Jackie Err My commission expires 05-23-2034
50



SITE PLANS AND PLATS: BY CHECKING THIS BOX YOU ACKNOWLEDGE THAT DUE TO THE PASSAGE OF HB3167 THE CITY NO LONGER HAS FLEXIBILITY WITH REGARD TO ITS APPROVAL PROCESS, AND FAILURE TO ADDRESS ANY OF STAFF'S COMMENTS BY THE DATE PROVIDED ON THE DEVELOPMENT CALENDAR WILL RESULT IN THE DENIAL OF YOUR CASE.

OWNER/APPLICANT/AGENT INFORMATION IPLEASE PRINT/CHECK THE PRIMARY CONTACT/ORIGINAL SIGNATURES ARE REQUIRED]

	Alvin Moton Jr., James Moton, Terra Moton, Debra Heard, Beulah Robertson, Tony Moton, Kathy Moton	APPLICANT	RIV Properties LLC RIJ Rockwall LLC
CONTACT PERSON	David Stubblefield	CONTACT PERSON	Asher Hamilton
ADDRESS	709B W Rusk St #520	ADDRESS	PO Box 192054
CITY, STATE & ZIP	Rockwall, TX 75087	CITY, STATE & ZIP	Dallas, TX 75219
PHONE	(972) 772-0100	PHONE	(214) 908-4684
E-MAIL	david@davidstubblefield.com	E-MAIL	ahamilton@realtyinvestments.com

NOTARY VERIFICATION [REQUIRED]

BEFORE ME, THE UNDERSIGNED AUTHORITY, ON THIS DAY PERSONALLY APPEARED JUNES LOREN MOTOR [OWNER] THE UNDERSIGNED, WHO STATED THE INFORMATION ON THIS APPLICATION TO BE TRUE AND CERTIFIED THE FOLLOWING

"I HEREBY CERTIFY THAT I AM THE OWNER FOR THE PURPOSE OF THIS APPLICATION, ALL INFORMATION SUBMITTED HER TO COVER THE COST OF THIS APPLICATION, HAS BEEN PAID TO THE CITY OF RO	EIN IS TRUE AND CORRECT; AND THE APPLICATION FEE OF SKWALL ON THIS THE / S DAY OF
20 22 BY SIGNING THIS APPLICATION. I AGREE THAT THE CITY OF ROCKWALL	(I.E. "CITY") IS AUTHORIZED AND PERMITTED TO PROVIDE
INFORMATION CONTAINED WITHIN THIS APPLICATION TO THE PUBLIC. THE CITY IS ALSO AUTHORIZED AND PERMI SUBMITTED IN CONJUNCTION WITH THIS APPLICATION, IF SUCH REPRODUCTION IS ASSOCIATED OR IN RESPONSE TO A R	THE TO REPRODUCE ANY COPYRIGHTED INFORMATION
	1 - 197 NOFARV ID # 1955980 1
GIVEN UNDER MY HAND AND SEAL OF OFFICE ON THIS THE 5th DAY OF December 2022	My Commission Expires May 23, 2025
OWNER'S SIGNATURE JUMER X. UNICON	3
NOTARY PUBLIC IN AND FOR THE STATE OF TEXAS A Chie Energy	MY COMMISSION EXPIRES 05-33-3025

DEVELOPMENT APPLICATION

				·			
	DEVELOPMENT APPL City of Rockwall Planning and Zoning Departme 385 S. Goliad Street Rockwall, Texas 75087	nning and Zoning Department S. Goliad Street		STAFF USE ONLY PLANNING & ZONING CASE NO. <u>NOTE:</u> THE APPLICATION IS NOT CONSIDERED ACCEPTED BY THE CITY UNTIL THE PLANNING DIRECTOR AND CITY ENGINEER HAVE SIGNED BELOW. DIRECTOR OF PLANNING: CITY ENGINEER:			
PLEASE CHECK THE AP	PROPRIATE BOX BELOW TO INDICATE THE TY	YPE OF DEVELOPME	NT REQUEST [SEI	ECT ONLY ONE BOX]			
PRELIMINARY PL FINAL PLAT (\$300 REPLAT (\$300.00 AMENDING OR MI PLAT REINSTATE SITE PLAN APPLICA SITE PLAN (\$250.00)	100.00 + \$15.00 ACRE) ¹ AT (\$200.00 + \$15.00 ACRE) ¹ .00 + \$20.00 ACRE) ¹ + \$20.00 ACRE) ¹ NOR PLAT (\$150.00) MENT REQUEST (\$100.00) <i>TION FEES:</i>	□ ZONI □ SPEC □ SPEC □ PD D OTHER □ TREE □ VARI NOTES: □ IN DETEF PER ACRE □ A \$1.00	CIFIC USE PERMIT EVELOPMENT PLA APPLICATION FEE REMOVAL (\$75.00 ANCE REQUEST/S AMOUNT FOR REQUEST MOUNT FOR REQUEST OF FEE WILL BE ADDE	00 + \$15.00 ACRE) 1 (\$200.00 + \$15.00 ACR NS (\$200.00 + \$15.00 / S:)) PECIAL EXCEPTIONS SON LESS THAN ONE ACRE, D TO THE APPLICATION FE	ACRE) ¹ (\$100.00) ² WHEN MULTIPLYING BY THE		
PROPERTY INFOR	MATION [PLEASE PRINT]		en sintanis and shares are				
ADDRESS	19920 MOTON, BLOCK 1, LOT 1,	FRONTAGE					
SUBDIVISION	19921 MOTON, BLOCK 1, LOT 2,	FRONTAGE	LC	T	BLOCK		
GENERAL LOCATION							
ZONING, SITE PLA		PLEASE PRINT]					
CURRENT ZONING	PD-32	CURRE	NT USE Undevel	oped			
PROPOSED ZONING	PD-32	PROPOSI	ED USE Condom	inium			
ACREAGE	.12 LOTS [CUR	RENT] N/A		LOTS [PROPOSED]	N/A		
REGARD TO ITS AP	PLATS: BY CHECKING THIS BOX YOU ACKNOWLEL PROVAL PROCESS. AND FAILURE TO ADDRESS AN NIAL OF YOUR CASE.	DGE THAT DUE TO TH NY OF STAFF'S COMM	HE PASSAGE OF <u>HB</u> ENTS BY THE DATE	<u>3167</u> THE CITY NO LON PROVIDED ON THE DEV	GER HAS FLEXIBILITY WITH ELOPMENT CALENDAR WILL		
OWNER/APPLICA	NT/AGENT INFORMATION [PLEASE PRI	INT/CHECK THE PRIMA	RY CONTACT/ORIGI	NAL SIGNATURES ARE			
	Alvin Moton Jr., James Moton, Terra Moton, Debra Heard, Beulah Robertson, Tony Moton, Kathy Moto		CANT RIV P	operties ELC REV P	Rockwall LLC		
	David Stubblefield	CONTACT PE	RSON Asher	Hamilton	- White		

CITY, STATE & ZIP	Rockwall, TX 75087	CITY, STATE & ZIP	Dallas, TX 75219
PHONE	(972) 772-0100	PHONE	(214) 908-4684
E-MAIL	david@davidstubblefield.com	E-MAIL	ahamilton@realtyinvestments.com

ADDRESS

NOTARY VERIFICATION (REQUIRED) BEFORE ME, THE UNDERSIGNED AUTHORITY, ON THIS DAY PERSONALLY APPEARED ALVIN DUVID MOTOR, JR [OWNER] THE UNDERSIGNED, WHO STATED THE INFORMATION ON THIS APPLICATION TO BE TRUE AND CERTIFIED THE FOLLOWING:

ADDRESS

PO Box 192054

"I HEREBY CERTIFY THAT I AM THE OWNER FOR THE PURPOSE OF THIS APPLICATION; ALL INFORMATION SUBMITTED HER \$	EIN IS TRUE AND CORRECT; AND THE APPLICATION FEE OF KWALL ON THIS THE DAY OF
Decompsel 20 22 BY SIGNING THIS APPLICATION I AGREE THAT THE CITY OF ROCKWALL	(LE "CITY") IS ANTHORIZED AND PERMITTED TO PROVIDE
INFORMATION CONTAINED WITHIN THIS APPLICATION TO THE PUBLIC. THE CITY IS ALSO AUTHORIZED AND PERMI SUBMITTED IN CONJUNCTION WITH THIS APPLICATION, IF SUCH REPRODUCTION IS ASSOCIATED OR IN RESPONSE TO A RE	EQUEST FOR RUBLIC INFORMATION KVIN
GIVEN UNDER MY HAND AND SEAL OF OFFICE ON THIS THE BOA DAY OF December 20,32	My Commission Expires May 23, 2025
OWNER'S SIGNATURE UL A the	
NOTARY PUBLIC IN AND FOR THE STATE OF TEXAS Jackie From	MY COMMISSION EXPIRES (05-23-2025

709B W Rusk St #520

52

\frown				- STAF	USE ONLY		
RA	City of Rock Planning an 385 S. Goliad Rockwall, Te	d Zoning Department Street as 75087		PLANI NOTE: CITY U SIGNE DIREC CITY E	NING & ZONING CASE NO THE APPLICATION IS NO INTIL THE PLANNING DIF D BELOW. TOR OF PLANNING: ENGINEER:	OT CONSIDEI RECTOR AND	
PLEASE CHECK THE A	PPROPRIATE BOX B	ELOW TO INDICATE THE TYPE	OF DEVELOPME	NT REQ	UEST [SELECT ONLY	ONE BOX]:	
PRELIMINARY P FINAL PLAT (\$30 REPLAT (\$300.00 AMENDING OR M PLAT REINSTAT SITE PLAN APPLIC. SITE PLAN (\$250	\$100.00 + \$15.00 ACF LAT (\$200.00 + \$15.00 0.00 + \$20.00 ACRE)) + \$20.00 ACRE) ¹ MINOR PLAT (\$150.00 EMENT REQUEST (\$ ATION FEES: .00 + \$20.00 ACRE) ¹) ÁCRE) 1 1	ZONII SPEC PD DI OTHER TREE VARIA NOTES: ND ETER PER ACREA A \$1,000	NG CHAI CIFIC USI EVELOPI APPLICA REMOV ANCE RE MINING TH AMOUNT. F	ATION FEES: NGE (\$200.00 + \$15.00 E PERMIT (\$200.00 + \$ MENT PLANS (\$200.00 ITION FEES: AL (\$75.00) EQUEST/SPECIAL EXC OR REQUESTS ON LESS THAN OR REQUESTS ON LESS THAN ILL BE ADDED TO THE APP TION WITHOUT OR NOT IN (15.00 ÁCRE + \$15.00 A(EPTIONS (\$ CT ACREAGE V N ONE ACRE, RC LICATION FEE	CRE) ¹ S100.00) ² WHEN MULTIPLYING BY THE DUND UP TO ONE (1) ACRE. FOR ANY REQUEST THAT
PROPERTY INFO	RMATION (PLEAS	E PRINT]					
ADDRESS	19920 MOT	ON, BLOCK 1, LOT 1, FR	ONTAGE				
SUBDIVISION	19921 MOT	ON, BLOCK 1, LOT 2, FR	ONTAGE		LOT		BLOCK
GENERAL LOCATION							
ZONING, SITE PL	AN AND PLATT	ING INFORMATION [PLEA	SE PRINT]				
CURRENT ZONING	PD-32		CURREN	IT USE	Undeveloped		
PROPOSED ZONING	PD-32		PROPOSE	D USE	Condominium		
ACREAGE	,12	LOTS [CURREN	T] N/A		LOTS [PRC	POSED]	N/A
REGARD TO ITS A		THIS BOX YOU ACKNOWLEDGE ND FAILURE TO ADDRESS ANY OF					
OWNER/APPLICA		ORMATION [PLEASE PRINT/C	HECK THE PRIMA	RY CONT	ACT/ORIGINAL SIGNATI	JRES ARE RE	EQUIRED]
Ø OWNER		es Moton, Terra Moton, Debra tson, Tony Moton, Kathy Moton		CANT	RIV Properties LLC	RIVR	ockuglice
CONTACT PERSON	David Stubblefield			RSON	Asher Hamilton		

oon nor renoon	David Olabbiciicid	oon nitor i Endon	
ADDRESS	709B W Rusk St #520	ADDRESS	PO Box 192054
CITY, STATE & ZIP	Rockwall, TX 75087	CITY, STATE & ZIP	Dallas, TX 75219
PHONE	(972) 772-0100	PHONE	(214) 908-4684
E-MAIL	david@davidstubblefield.com	E-MAIL	ahamilton@realtyinvestments.com

NOTARY VERIFICATION [REQUIRED]

21-130M [OWNER] THE UNDERSIGNED, WHO BEFORE ME, THE UNDERSIGNED AUTHORITY, ON THIS DAY PERSONALLY APPEARED KELL 0 STATED THE INFORMATION ON THIS APPLICATION TO BE TRUE AND CERTIFIED THE FOLLOWING.

NFORMATION CONTAINED WITHIN THIS APPLICATION TO THE PUBLIC. THE CITY IS ALSO AUTHORIZED AND PERMITTED. TO REPRODUCE ANY COPYRIGHTED INFORMATION SUBMITTED IN CONTAINED WITHIN THIS APPLICATION TO THE POBLIC. THE OTT IS ALSO ACTIONZED AND FERMINED FOR PUBLIC INFORMATION." SUBMITTED IN CONJUNCTION WITH THIS APPLICATION, IF SUCH REPRODUCTION IS ASSOCIATED OR IN RESPONSE TO A REQUEST FOR PUBLIC INFORMATION." - Ferr Notary ID #1955986 GIVEN UNDER MY HAND AND SEAL OF OFFICE ON THIS THE 50 20 DAYOF My Commission Expires May 23. 2025 OWNER'S SIGNATURE 05-23-2025

DEVELOPMENT APPLICATION

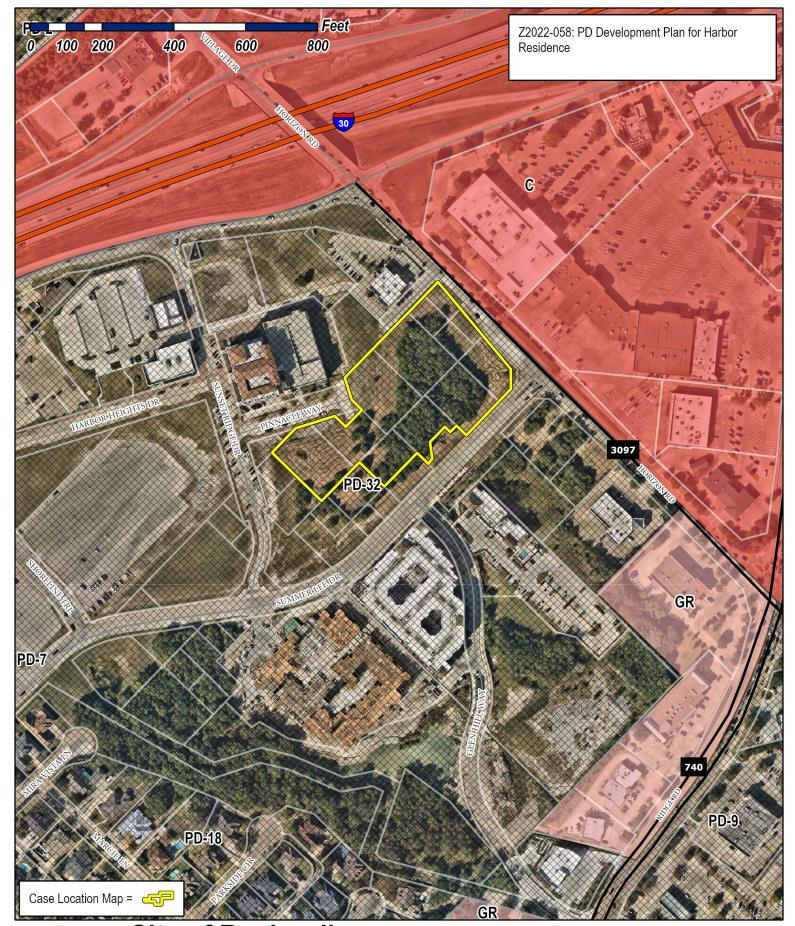
4

NOTARY PUBLIC IN AND FOR THE STATE OF TEXAS

MY COMMISSION EXPIRES

53

entisign ID: 6FA2B186-FCF	E-4520-A499-FA7E89176216		
	DEVELOPMENT APPLI	CATION	СС 9 ———
K. YA	City of Rockwall		PLANNING & ZONING CASE NO.
	Planning and Zoning Department 385 S. Goliad Street	nt	NOTE: THE APPLICATION IS NOT CONSIDERED ACCEPTED BY TH CITY UNTIL THE PLANNING DIRECTOR AND CITY ENGINEER HAVE SIGNED BELOW.
	Rockwall, Texas 75087		DIRECTOR OF PLANNING:
PLEASE CHEOK T			CITY ENGINEER:
PLEASE CHECK TH	HE APPROPRIATE BOX BELOW TO INDICATE THE TYPE	PE OF DEVELOPME	NT REQUEST ISELECT ONLY ONE BOX
MASTER PL	AT (\$100.00 + \$15.00 ACREVI	ZONING	APPLICATION FEES:
LI PRELIMINAR	Y PLAT (\$200.00 + \$15.00 ACDENT		NG CHANGE (\$200 00 + \$15 00 ACRE) 1
LI REPLAT (\$30	(\$300.00 + \$20.00 ACRE) 1 0.00 + \$20.00 ACRE) 1		IFIC USE PERMIT (\$200.00 + \$15.00 ACRE) 1 * 2 EVELOPMENT PLANS (\$200.00 + \$15.00 ACRE) 1
AMENDING (R MINOR PLAT (\$150.00)	II UTHER A	APPLICATION FEES
SITE PLAN ADD	ATEMENT REQUEST (\$100.00)		REMOVAL (\$75.00) NCE REQUEST/SPECIAL EXCEPTIONS (\$100.00) ²
SITE PLAN (S	LICATION FEES: 250.00 + \$20.00 ACRE) 1	1. IN DETERM	
AMENDED SI	TE PLAN/ELEVATIONS/LANDSCAPING PLAN (\$100.00)	A \$1,000 0	AINING THE FEE. PLEASE USE THE EXACT ACREAGE WHEN MULTIPLYING BY THE MOUNT. FOR REQUESTS ON LESS THAN ONE ACRE, ROUND UP TO ONE (1) ACRE. ₩ FEE WILL BE ADDED TO THE APPLICATION SEE FOR THE ADDED TO THE APPLICATION.
		INVOLVES C	WOUNT. FOR REDUESTS ON LESS THAN ONE ACRE, ROUND UP TO ONE (1) ACRE. M_{2} FEE WILL BE ADDED TO THE APPLICATION FEE FOR ANY REQUEST THAT ONSTRUCTION WITHOUT OR NOT IN COMPLIANCE TO AN APPROVED BUILDING
PROPERTY INF	ORMATION [PLEASE PRINT]		
ADDRE	·····································	10 Million Protection Protection and	
SUBDIVISIO	19922 MUTON BLOCK 1 1 OT 3 1	RONTAGE	
	19923 MOTON, BLOCK 1, LOT 4, F	RONTAGE	LOT
GENERAL LOCATIO	ON	and the second second	BLOCK
ZONING, SITE F	LAN AND PLATTING INFORMATION (PLE	这些人的关系的问题	
CURRENT ZONIN	G PD-32	ASE PRINT]	
		CURRENT	USE Undeveloped
PROPOSED ZONIN	G PD-32	PROPOSED	USE Condominium
ACREAG	E .22 LOTS [CURREN	N/A	
SITE PLANS AN	D PLATE DV CUEOKING THE	行政治政治的抵抗性	LOTS [PROPOSED] N/A
REGARD TO ITS RESULT IN THE	APPROVAL PROCESS, AND FAILURE TO ADDRESS ANY O DENIAL OF YOUR CASE.	THAT DUE TO THE I F STAFF'S COMMENT	PASSAGE OF <u>HB3167</u> THE CITY NO LONGER HAS FLEXIBILITY WIT S BY THE DATE PROVIDED ON THE DEVELOPMENT CALENDAR WIL
DWNER/APPLIC	ANT/AGENT INFORMATION [PLEASE PRINT/C Judy Grace Bryant, individually and as Administrator of the Estate of Douglass Frederick Wand	HECK THE DOMARY	
OWNER	Judy Grace Bryant, individually and as Administrator of the Estate of Douglass Frederick Wygal, Deceased		CONTACT/ORIGINAL SIGNATURES ARE REQUIRED]
CONTACT PERSON	David Stubblefield		HIV Properties LLC RIV ROCKWall LLC
ADDRESS	709B W Rusk St #520	CONTACT PERSO	
		ADDRES	SS PO Box 192054
CITY, STATE & ZIP	Badeu II Typesaa		
	Rockwall, TX 75087	CITY, STATE & Z	IP Dallas, TX 75219
PHONE	(972) 772-0100	PHON	
E-MAIL	david@davidstubblefield.com	E-MA	
OTARY VERIFIC	CATION [REQUIRED]		and much great ynvestments.com
		D Judy G	
	THE INCLUSION TO BE TRUE AND CERTIFIED THE	FOLLOWING	TACE BIAT [OWNER] THE UNDERSIGNED, WHO
Dea weller	AM THE OWNER FOR THE PURPOSE OF THIS APPLICATION; AL	LL INFORMATION SUBA	MITTED HEREIN IS TRUE AND CORRECT; AND THE APPLICATION FEE OF
FORMATION CONTAINED	TO COVER THE COST OF THIS APPLICATION; AL 20 20 BY SIGNING THIS APPLICATION, HA WITHIN THIS APPLICATION TO THE PUBLIC. THE CITY IS ON WITH THIS APPLICATION, IF SUCH REPRODUCTION IS ASSO	S BEEN PAID TO THE C EE THAT THE CITY OF ALSO AUTHORIZED A DCIATED OR IN RESPO	ITY OF ROCKWALL ON THIS THE
VEN UNDER MY HAND A	IND SEAL OF OFFICE ON THIS THE DAY OF	ee de	THERESAL M
	OWNER'S SIGNATURE	Comp 5 . 20_	Notary ID #1309
)TARY PUBLIC IN AND F	OR THE STATE OF TEXAS	e Drya	My Commission Evolutions December 8, 2014
	Musa \$	Typer	WY COMMISSION EXPIRES 12.00.2024
DEL	ELOPMENT APPLICATION L C	1	L 99 . 54
		4	





City of Rockwall Planning & Zoning Department 385 S. Goliad Street Rockwall, Texas 75087 (P): (972) 771-7745 (W): www.rockwall.com

The City of Rockwall GIS maps are continually under development and therefore subject to change without notice. While we endeavor to provide timely and accurate information, we make no guarantees. The City of Rockwall makes no warranty, express or implied, including warranties of merchantability and fitness for a particular purpose. Use of the information is the sole responsibility of the user.

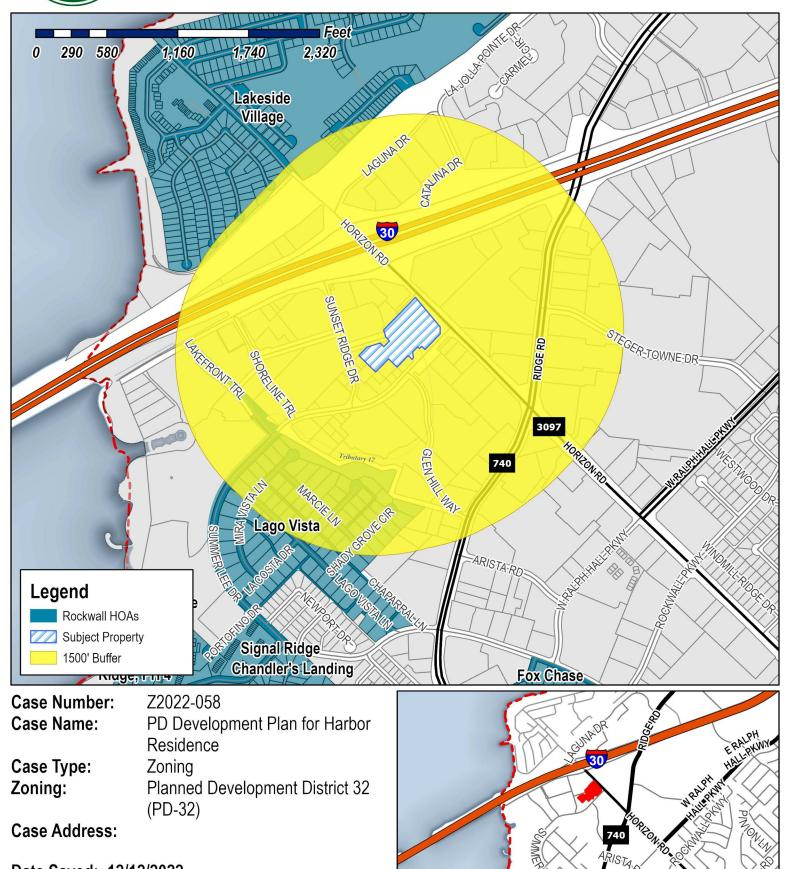


City of Rockwall Planning & Zoning Department 385 S. Goliad Street

Rockwall, Texas 75087

(P): (972) 771-7745 (W): www.rockwall.com The City of Rockwall GIS maps are continually under development and therefore subject to change without notice. While we endeavor to provide timely and accurate information, we make no guarantees. The City of Rockwall makes no warranty, express or implied, including warranties of merchantability and fitness for a particular purpose. Use of the information is the sole responsibility of the user.





Date Saved: 12/12/2022 For Questions on this Case Call (972) 771-7745

Lee, Henry

From:	Guevara, Angelica
Sent:	Wednesday, December 14, 2022 3:03 PM
Cc:	Miller, Ryan; Ross, Bethany; Chapin, Sarah; Lee, Henry
Subject:	Neighborhood Notification Program [Z2022-058]
Attachments:	Public Notice Z2022-058.pdf; HOA Map Z2022-058.pdf

HOA/Neighborhood Association Representative:

Per your participation in the <u>Neighborhood Notification Program</u>, you are receiving this notice to inform your organization that a zoning case has been filed with the City of Rockwall that is located within 1,500-feet of the boundaries of your neighborhood. As the contact listed for your organization, you are encouraged to share this information with the residents of your subdivision. Please find the attached map detailing the property requesting to be rezoned in relation to your subdivision boundaries. Additionally, below is the summary of the zoning case that will be published in the Rockwall Herald Banner on <u>December 16, 2022</u>. The Planning and Zoning Commission will hold a public hearing on <u>Tuesday, January 10, 2023 at 6:00 PM</u>, and the City Council will hold a public hearing on <u>Tuesday, January 17, 2023 at 6:00 PM</u>. Both hearings will take place at 6:00 PM at City Hall, 385 S. Goliad, Rockwall, TX 75087.

All interested parties are encouraged to submit public comments via email to <u>Planning@rockwall.com</u> at least 30 minutes in advance of the meeting. Please include your name, address, and the case number your comments are referring to. These comments will be read into the record during each of the public hearings. Additional information on all current development cases can be found on the City's website: <u>https://sites.google.com/site/rockwallplanning/development/development-cases.</u>

Z2022-058: PD Development Plan for a 176-Unit Condominium Building

Hold a public hearing to discuss and consider a request by Asher Hamilton on behalf of RIV Properties, Alvin Moton Jr., James Moton, Terra Moton, Debra Heard, Beulah Robertson, Tony Moton, and Kathy Moton for the approval of a <u>PD Development Plan</u> for a 176-unit condominium building on a 3.59-acre tract of land identified as Lots 1 & 2, Block1; Lots 1, 2, 3, & 4, Block 2; Lots 1, 2, 3, & 4, Block 3; Lots 1, 2, 3, & 4, Block 5; Lots 1 & 2 and a portion of Lots 3 & 4, Block 6; Lots 2, 3, & 4, Block 7; Lots 1 & 2, Block 8; and Lots 1, 2, 3, & 4, Block 9, Moton Addition, City of Rockwall, Rockwall County, Texas, situated within the *Hillside Mixed Use Subdistrict* and the *Horizon/Summer Lee Subdistrict* of Planned Development District 32 (PD-32), generally located at the southwest corner of the intersection of Horizon Road and Summer Lee Drive, and take any action necessary.

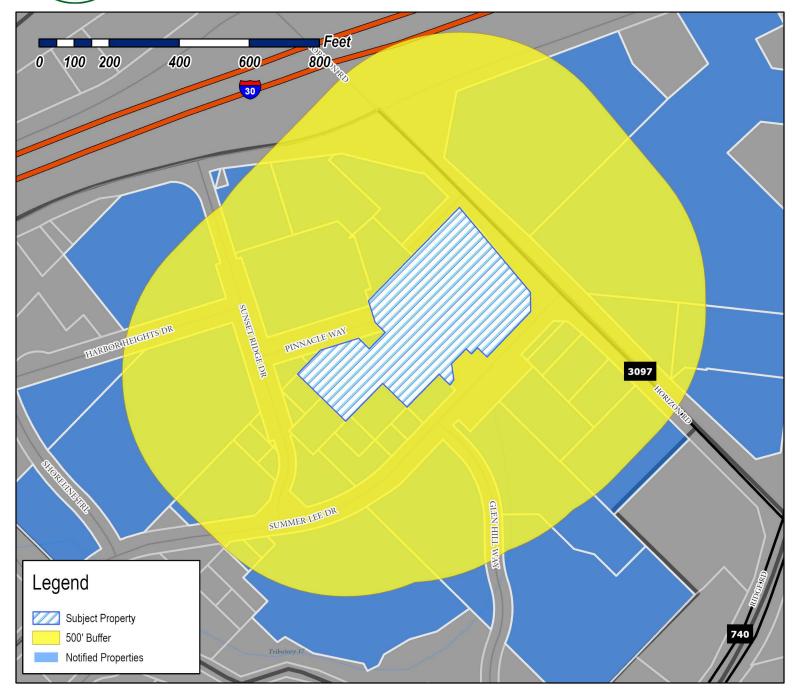
Thank you,

Angelica Guevara

Planning Technician Oty of Rockwall Planning & Zoning 385 S. Goliad Street Rockwall, TX 75087 Office: 972-771-7745 Direct: 972-772-6438 City of Rockwall Planning & Zoning Department 385 S. Goliad Street

Planning & Zoning Departm 385 S. Goliad Street Rockwall, Texas 75087 (P): (972) 771-7745 (W): www.rockwall.com The City of Rockwall GIS maps are continually under development and therefore subject to change without notice. While we endeavor to provide timely and accurate information, we make no guarantees. The City of Rockwall makes no warranty, express or implied, including warranties of merchantability and fitness for a particular purpose. Use of the information is the sole responsibility of the user.





Case Number: Case Name:

Case Type:

Zoning:

Z2022-058 PD Development Plan for Harbor Residence Zoning Planned Development District 32 (PD-32)

Case Address: Date Saved: 12/12/2022

For Questions on this Case Call: (972) 771-7746

SONG CORPORATION 1200 HORIZON RD ROCKWALL, TX 75032

MHC ROCKWALL LLC 1468 KIMBROUGH RD SUITE 103 GERMANTOWN, TN 38138

ADEBOWALE OLUMIDE 17639 TRINITY MEADOW LANE RICHMOND, TX 77407

> RESIDENT 2500 SUMMER LEE DR ROCKWALL, TX 75032

RESIDENT 2620 SUNSET RIDGE DR ROCKWALL, TX 75032

101 HUBBARD DR LLC 2701 SUNSET RIDGE DR SUITE 610 ROCKWALL, TX 75032

101 HUBBARD DR LLC 2701 SUNSET RIDGE DR SUITE 610 ROCKWALL, TX 75032

MOTON ALVIN D SR & ETHEL 3419 LILY LN ROWLETT, TX 75089

KATHERINE BANNER FAMILY TRUST KATHERINE BANNER- TRUSTEE 4 CHURCH HILL ROAD HIGH FALLS, NY 12240

ATTICUS SUMMER LEE TOWNHOMES LLC 5339 ALPHA ROAD SUITE 300 DALLAS, TX 75240 CAIN DOYLE E 1375 COUNTY ROAD 2290 MINEOLA, TX 75773

ROCKWALL HARBOR HILL, LTD 15653 HIGHWAY 243 KAUFMAN, TX 75142

WHITE MICHAEL AND MARION E WILSON AND DIMENSIONS REAL ESTATE SERVICES LLC 2304 W WHEATLAND RD DALLAS, TX 75232

> RESIDENT 2500 SUMMER LEE DR ROCKWALL, TX 75032

RESIDENT 2651 SUNSET RIDGE DR ROCKWALL, TX 75032

HH RETAIL CENTER LP 2701 SUNSET RIDGE DR SUITE 610 ROCKWALL, TX 75032

> RESIDENT 2850 RIDGE RD ROCKWALL, TX 75032

MOTON ETHEL REED C/O OF TONY C MOTON 3419 LILY LN ROWLETT, TX 75089

RESIDENT 405 I30 ROCKWALL, TX 75032

EIGHTYTWENTY REAL ESTATE HOLDINGS LLC 5740 PROSPECT AVE SUITE 2001 DALLAS, TX 75206 CAIN DOYLE 1375 COUNTY ROAD 2290 MINEOLA, TX 75773

BENT TREE REALTY CO 16475 DALLAS PKWY STE 880 ADDISON, TX 75001

> RESIDENT 2400 SUMMER LEE DR ROCKWALL, TX 75032

BRYANT JUDY GRACE AND DOUGLASS FREDERICK WYGAL 2528 MARK MESQUITE, TX 75150

> RESIDENT 2701 SUNSET RIDGE ROCKWALL, TX 75032

HARBOR HEIGHTS INVESTORS LP 2701 SUNSET RIDGE DR SUITE 610 ROCKWALL, TX 75032

> RESIDENT 2860 RIDGE RD ROCKWALL, TX 75032

CITY OF ROCKWALL ATTN;MARY SMITH 385 S GOLIAD ST ROCKWALL, TX 75087

ATTICUS REAL ESTATE SERVICES INC 5339 ALPHA RD STE 300 DALLAS, TX 75240

> RESIDENT 600 HORIZON DR ROCKWALL, TX 75032

CARSON MARK R 701 N MUNSON RD ROYSE CITY, TX 75189

SPATEX GROUP PARTNERSHIP C/O GARY SHULTZ PO BOX 190569 DALLAS, TX 75219

> W & R PROPERTIES INC PO BOX 657 KAUFMAN, TX 75142

BUILDERS ASSOCIATES #3 ATTN: ARNOLD SCHLESINGER 9595 WILSHIRE BLVD STE 700 BEVERLY HILLS, CA 90212

> CULPEPPER /SPATEX JV %GARY SHULTZ PO BOX 190569 DALLAS, TX 75219

TX FLORENCE APARTMENTS LLC 9757 NE JUANITA DRIVE SUITE 300 KIRKLAND, WA 98034

SPATEX GROUP PARTNERSHIP C/O GARY SHULTZ PO BOX 190569 DALLAS, TX 75219

PUBLIC NOTICE

Property Owner and/or Resident of the City of Rockwall:

You are hereby notified that the City of Rockwall Planning and Zoning Commission and City Council will consider the following application:

Z2022-058: PD Development Plan for a 176-Unit Condominium Building

Hold a public hearing to discuss and consider a request by Asher Hamilton on behalf of RIV Properties, Alvin Moton Jr., James Moton, Terra Moton, Debra Heard, Beulah Robertson, Tony Moton, and Kathy Moton for the approval of a <u>PD Development Plan</u> for a 176-unit condominium building on a 3.59-acre tract of land identified as Lots 1 & 2, Block1; Lots 1, 2, 3, & 4, Block 2; Lots 1, 2, 3, & 4, Block 3; Lots 1, 2, 3, & 4, Block 5; Lots 1 & 2 and a portion of Lots 3 & 4, Block 6; Lots 2, 3, & 4, Block 7; Lots 1 & 2, Block 8; and Lots 1, 2, 3, & 4, Block 9, Moton Addition, City of Rockwall, Rockwall County, Texas, situated within the Hillside Mixed Use Subdistrict and the Horizon/Summer Lee Subdistrict of Planned Development District 32 (PD-32), generally located at the southwest corner of the intersection of Horizon Road and Summer Lee Drive, and take any action necessary.

For the purpose of considering the effects of such a request, the Planning and Zoning Commission will hold a public hearing on <u>Tuesday, January 10, 2023 at 6:00</u> <u>PM</u>, and the City Council will hold a public hearing on <u>Tuesday, January 17, 2023 at 6:00</u> <u>PM</u>. These hearings will be held in the City Council Chambers at City Hall, 385 S. Goliad Street.

As an interested property owner, you are invited to attend these meetings. If you prefer to express your thoughts in writing please return the form to:

Henry Lee Rockwall Planning and Zoning Dept. 385 S. Goliad Street Rockwall, TX 75087

You may also email your comments to the Planning Department at planning@rockwall.com. If you choose to email the Planning Department please include your name and address for identification purposes.

Your comments must be received by <u>Tuesday, January 17, 2023 at 4:00 PM</u> to ensure they are included in the information provided to the City Council.

Sincerely,

Ryan Miller, AICP

Director of Planning & Zoning



MORE INFORMATION ON THIS CASE CAN BE FOUND AT: https://sites.google.com/site/rockwallplanning/development/development-cases

- - PLEASE RETURN THE BELOW FORM

Case No. Z2022-058: PD Development Plan for a 176-Unit Condominium Building

Please place a check mark on the appropriate line below:

I am in favor of the request for the reasons listed below.

I am opposed to the request for the reasons listed below.

Name:

Address:

Tex. Loc. Gov. Code, Sec. 211.006 (d) If a proposed change to a regulation or boundary is protested in accordance with this subsection, the proposed change must receive, in order to take effect, the affirmative vote of at least three-fourths of all members of the governing body. The protest must be written and signed by the owners of at least 20 percent of either: (1) the area of the lots or land covered by the proposed change; or (2) the area of the lots or land immediately adjoining the area covered by the proposed change and extending 200 feet from that area.

PLEASE SEE LOCATION MAP OF SUBJECT PROPERTY ON THE BACK OF THIS NOTICE

Lee, Henry

From:	Tiki Sherman <tiki_sherman@msn.com></tiki_sherman@msn.com>		
Sent:	Wednesday, December 14, 2022 11:33 AM		
То:	Lee, Henry		
Subject:	Condos at Summer Lee and Horizon		

Good afternoon Mr. Lee,

I am opposed to more multi family condos being built in Rockwall.

My property backs up to Summer Lee. I don't want to hear even more traffic on my road. It already takes 15-20 minutes to get on I-30 and I live less than 2 miles away.

I will be at the meeting on 12/27 and I will be voicing my opposition.

Sincerely,

Tiki Sherman 112 Mayflower CT 214-796-5291

Sent from my iPhone

CAUTION: This email originated from outside of the organization. Do not click links or open attachments unless you recognize the sender and know the content is safe.

Good evening,

My name is Debra Moton Heard and I live at 7021 Jack Franzen Dr, Garland, TX 75043.

I am in favor of the building of a 176 unit condominium being built on the property outlined in the case.

My reasons for agreeing are twofold.

1) I moved to Rockwall in 1967 in this area when the properties around Ridge Road and Horizon Rd. were filled with homes and only one gas station/convenience store. I am happy to see the growth in this community, and I would love to see our property providing housing for others.

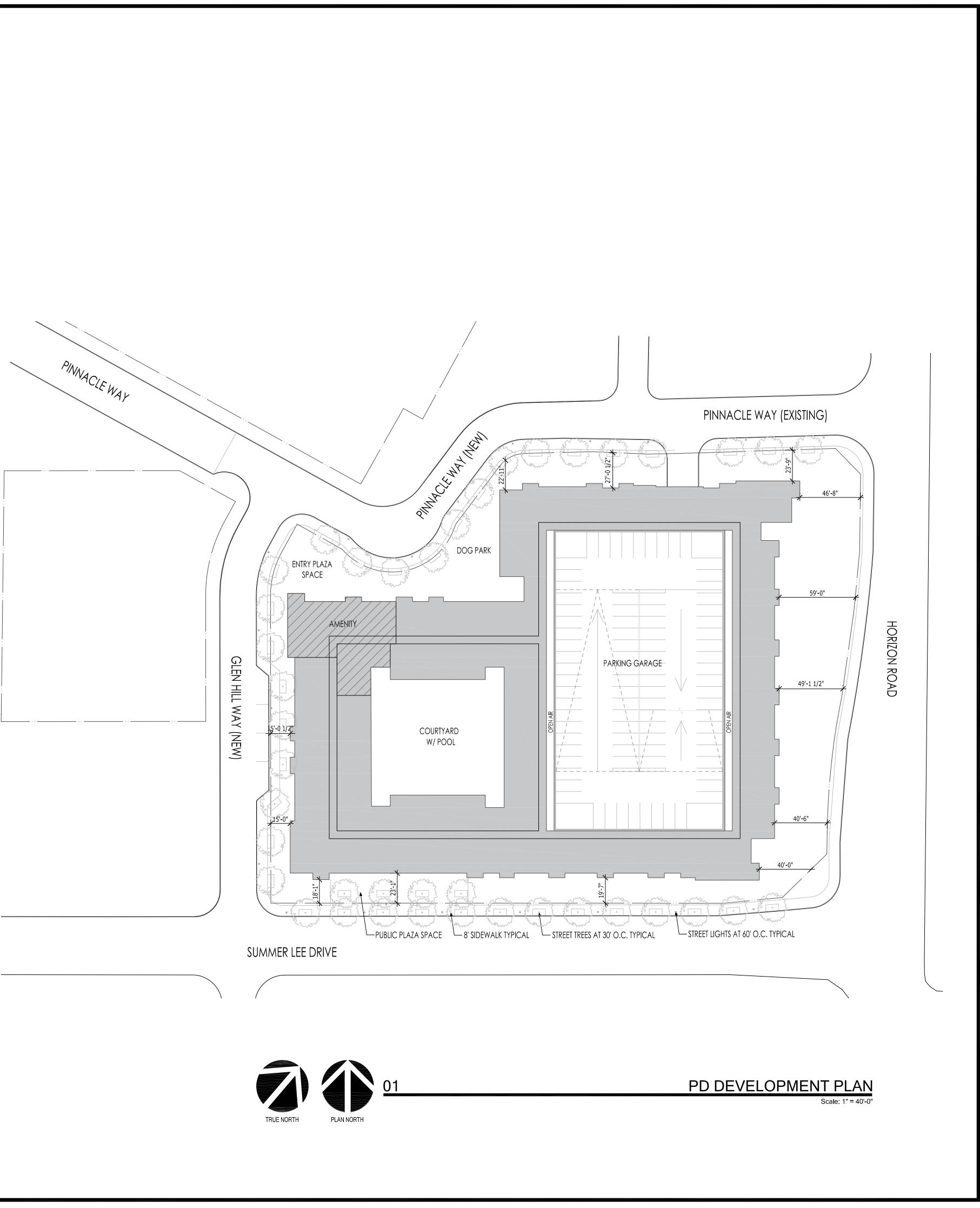
and

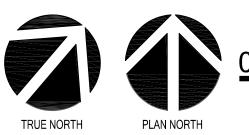
2) I would profit financially

Sent via the Samsung Galaxy S22 5G, an AT&T 5G smartphone Get <u>Outlook for Android</u>

CAUTION: This email originated from outside of the organization. Do not click links or open attachments unless you recognize the sender and know the content is safe.

PROJECT DATA			
SITE AREA: 3.3 ACRES (ESTIMATED) 66% LOT COVERAGE	REQUIRED PARH 1 BR UNITS 2 BR UNITS 3 BR UNITS	(ING: 108 UNITS 60 UNITS 8 UNITS	162 SPACES 120 SPACES 20 SPACES
 (1) THREE/FOUR STORY BUILDING 347,313 GSF 156,593 NRSF 890 SF AVG. UNIT SIZE 176 UNITS 	TOTAL UNITS PROVIDED PAR GARAGES TOTAL PARKING		302 SPACES 305 SPACES 305 SPACES
INTERIOR AMENITY SPACE 5,789 GSF	302 PARKING S @ 1.7 SPACE / U		DED





DESIGN BALANCE, INC. DESIGN BALANCE, INC. SQ31 RIDGE ROAD, SUITE 200 ROCKWALL, TEXAS 75087 214.668.2306
OWNER: RIV PROPERTIES, LLC P.O. BOX 192054 DALLAS, TX 75219 214.908.4684
HARBOR RESIDENCE Rockwall, texas
PROJECT NUMBER: 22008
DATE ISSUED: 01/10/2023
REVISIONS:
SHEET TITLE: PD DEVELOPMENT PLAN
SHEET NAME: A 100
CASE NUMBER: Z2022-058

CITY OF ROCKWALL

ORDINANCE NO. 22-36

AN ORDINANCE OF THE CITY COUNCIL OF THE CITY OF TEXAS, AMENDING PLANNED DEVELOPMENT ROCKWALL. DISTRICT 32 (PD-32) [ORDINANCE NO. 17-22] AND THE UNIFIED DEVELOPMENT CODE [ORDINANCE NO. 20-02] OF THE CITY OF ROCKWALL, AS HERETOFORE AMENDED, SO AS TO APPROVE A PD DEVELOPMENT PLAN FOR A CONDOMINIUM BUILDING ON A 3.59-ACRE TRACT OF LAND IDENTIFIED AS LOTS 1, 2, 3, & 4, BLOCK 2; LOTS 1, 2, 3, & 4, BLOCK 3; LOTS 1, 2, 3, & 4, BLOCK 5; LOTS 1 & 2 AND A PORTION OF LOTS 3 & 4, BLOCK 6; LOTS 2, 3, & 4, BLOCK 7; LOTS 1 & 2, BLOCK 8; AND LOTS 1, 2, 3, & 4, BLOCK 9, MOTON ADDITION, CITY OF ROCKWALL, ROCKWALL COUNTY, TEXAS AND MORE FULLY DESCRIBED AND DEPICTED HEREIN BY EXHIBIT 'A'; PROVIDING FOR SPECIAL CONDITIONS; PROVIDING FOR A PENALTY OF FINE NOT TO EXCEED THE SUM OF TWO THOUSAND DOLLARS (\$2,000.00) FOR EACH OFFENSE: PROVIDING FOR A SEVERABILITY CLAUSE; PROVIDING FOR A **REPEALER CLAUSE; PROVIDING FOR AN EFFECTIVE DATE.**

WHEREAS, the City has received a request from Asher Hamilton of RIV Properties, on behalf of Michael Gibson of Marion E. Wilson, Michael White, Dimensions Real Estates Services, LLC; Mark R. Carson; Allen Anderson; Gary Shultz of Culpepper/Spatex JV; and Robert Fields of In the Estate of Ernest Fields for the approval of a *PD Development Plan* for a 176-unit, condominium building to be situated within the *Hillside Mixed-Use Subdistrict* and the *Horizon/Summer Lee*, on a 3.95-acre tract of land identified as Lots 1, 2, 3, & 4, Block 2; Lots 1, 2, 3, & 4, Block 3; Lots 1, 2, 3, & 4, Block 5; Lots 1 & 2 and a portion of Lots 3 & 4, Block 6; Lots 2, 3, & 4, Block 7; Lots 1 & 2, Block 8; and Lots 1, 2, 3, & 4, Block 9, Moton Addition, City of Rockwall, Rockwall County, Texas and more fully described and depicted in *Exhibit 'A'* of this ordinance, which hereinafter shall be referred to as the *Subject Property* and incorporated by reference herein; and

WHEREAS, the Planning and Zoning Commission of the City of Rockwall and the governing body of the City of Rockwall in compliance with the laws of the State of Texas and the ordinances of the City of Rockwall have given the requisite notices by publication and otherwise, and have held public hearings and afforded a full and fair hearing to all property owners generally and to all persons interested in and situated in the affected area, and in the vicinity thereof, and the governing body in the exercise of its legislative discretion, has concluded that Planned Development District 32 (PD-32) [Ordinance No. 17-22] and the Unified Development Code [Ordinance No. 20-02] should be amended as follows:

NOW, THEREFORE, BE IT ORDAINED BY THE CITY COUNCIL OF THE CITY OF ROCKWALL, TEXAS:

SECTION 1. That the approval of this ordinance shall supersede Ordinance No. 22-10; and,

SECTION 2. That Planned Development District 32 (PD-32) [Ordinance No. 17-22] and the Unified Development Code [Ordinance No. 20-02], as heretofore amended, shall be further amended by adopting this *PD Development Plan* and amending the official zoning map of the City of Rockwall for the *Subject Property*; and,

SECTION 3. That development of the *Subject Property* shall generally be in accordance with the *Concept Plan*, depicted in *Exhibit 'B'* of this ordinance, attached hereto and incorporated herein by reference as *Exhibit 'B'*, which is deemed hereby to be a condition of approval of the amended zoning classification for the *Subject Property*; and,

SECTION 4. That development of the *Subject Property* shall generally be in accordance with the *Conceptual Building Elevations*, depicted in *Exhibit* 'C' of this ordinance, attached hereto and incorporated herein by reference as *Exhibit* 'C', which is deemed hereby to be a condition of approval of the amended zoning classification for the *Subject Property*; and,

SECTION 5. That the *Subject Property* shall be used only in the manner and for the purposes provided for in Planned Development District 32 (PD-32) [*Ordinance No. 17-22*], the Unified Development Code [*Ordinance No. 20-02*], and in compliance with the following conditions and requirements:

- (1) The development of the subject property shall generally conform to the *Concept Plan* depicted in *Exhibit 'B'* of this ordinance.
- (2) The development of the subject property shall generally conform to the proposed *Conceptual Building Elevations* depicted in *Exhibit* 'C' of this ordinance and to the design guidelines contained in *Resolution No. 10-40*.
- (3) The proposed condominium building shall not contain more than 176 urban residential units.
- (4) All building materials and color schemes proposed for this development should conform to the requirements stipulated by Planned Development District 32 (PD-32) [as amended].
- (5) Prior to the issuance of a building permit the applicant shall submit and seek approval for a detailed *PD Site Plan* that demonstrates compliance with all applicable standards of Planned Development District 32 (PD-32) [*as amended*] and with the requirements approved in this ordinance.
- (6) All buildings throughout the development shall be constructed with a consistent design scheme, incorporate four (4) sided architecture that creates an entry appearance on all four (4) sides, and be approved by the Architectural Review Board (ARB) at the time of the PD Site Plan.

SECTION 6. That any person, firm, or corporation violating any of the provisions of this ordinance shall be deemed guilty of a misdemeanor and upon conviction shall be punished by a penalty of fine not to exceed the sum of *Two Thousand Dollars* (\$2,000.00) for each offense and each and every day such offense shall continue shall be deemed to constitute a separate offense;

SECTION 7. That if any section, paragraph, or provision of this ordinance or the application of that section, paragraph, or provision to any person, firm, corporation or situation is for any reason judged invalid, the adjudication shall not affect any other section, paragraph, or provision of this ordinance or the application of any other section, paragraph or provision to any other person, firm, corporation or situation, nor shall adjudication affect any other section, paragraph, or provision of the Unified Development Code, and the City Council declares that it would have adopted the valid portions and applications of the ordinance without the invalid parts and to this end the provisions for this ordinance are declared to be severable;

SECTION 8. The standards in this ordinance shall control in the event of a conflict between this

ordinance and any provision of the Unified Development Code or any provision of the City Code. ordinance, resolution, rule, regulation, or procedure that provides a specific standard that is different from and inconsistent with this ordinance. References to zoning district regulations or other standards in the Unified Development Code (including references to the Unified Development Code), and references to overlay districts, in this ordinance or any of the Exhibits hereto are those in effect on the date this ordinance was passed and approved by the City Council of the City of Rockwall, Texas;

SECTION 9. That this ordinance shall take effect immediately from and after its passage;

PASSED AND APPROVED BY THE CITY COUNCIL OF THE CITY OF ROCKWALL, TEXAS, THIS THE 5TH DAY OF JULY, 2022.

Kevin Fowler, May

ATTEST:

Kristy Teague, City Secretary

APPROVED AS TO FORM: Frank J. Garza, City Attorney

1st Reading: June 20, 2022 2nd Reading: July 5, 2022



Exhibit 'A': Legal Description and Location Map

PARCEL 1 (TRACTS 1 & 2)

<u>TRACT 1:</u> All that certain 0.705-acre tract of land in the Edward Teal Survey, Abstract No. 207, Rockwall County, Texas and being Lot 2 and part of Lots 1, 3 and 4, of Block 2 and Lots 1 and 2 and part of Lots 3 and 4, of Block 4 of George Morton Estate, an addition to the City of Rockwall, recorded in Cabinet A, Slide 47B of the Plat Records of said county, and being part of the tract of land described in a Warranty Deed to Culpepper/Spatex Joint Venture, recorded in Volume 209, Page 475 of the Deed Records of said county, and being more particularly described by metes and bounds as follows:

BEGINNING at a ½-inch iron rebar with a cap (illegible) found at the north end of a corner clip at the intersection of Summer Lee Drive, a variable width public right-of-way and Horizon Drive, a variable width public right-of-way per the right-of-way dedication to the City of Rockwall recorded in Instrument Number2005-0000338484 of the Official Public Records of said county;

THENCE with the northwest right-of-way line of Summer Lee Drive the following courses and distances;

South 38°15'10" West, a distance of 44.84-feet to a ½-inch iron rebar with a cap (illegible) found for corner;

South 43°54'47" West, a distance of 14.91-feet to a ½-inch iron rebar with a cap (illegible) found for corner;

South 43°55'59" West, a distance of 131.01-feet to a ½-inch iron rebar with a cap (illegible) found for corner in the southwest line of said Lot 3, Block 4 and in the northeast line of Lot 4, Block 6 of said addition;

THENCE North 45°23'07" West, with said southwest line and said northeast line, passing at a distance of 38.12-feet, to a ½-inch iron rebar with a cap stamped "RPLS 6484" set for corner in said northwest rightof-way line and the east corner of a called 0.160-acre tract of land described in a General Warranty Deed to Mark R. Carson, recorded in Instrument Number 2008-00394439 of said Official Public Records, continuing with said southwest line of said Lot 3, Block 4, the southwest line of Lot 2, Block 4, the northwest line of said Lot 4, Block 6, the northwest line of Lot 1, Block 6 of said addition, and the northwest line of said 0.160-acre tract, in all, a total distance of 139.41-feet to a ½-inch iron rebar with a cap stamped "RPLS6484" set for the west corner of said Lot 2, Block 4, the north corner of said Lot 1,Block 6 and in the southeast line of a 40 foot wide easement, recorded in said addition;

THENCE North 43°50'43" East, with the northwest lines of said Lot 1 and Lot 2 Block 4 and said Lot 1 and Lot 2, Block 2 and said southeast line of said 40 foot wide easement, a distance of 230.94-feet to a ½-inch iron rebar with a cap stamped "RPLS 6484" set for corner in the southwest right-of-way line of said Horizon Drive at the beginning of a non-tangent curve to the left, with a radius of 510.50-feet and a chord which bears South 37°22'46" East, a distance of 14.17-feet;

THENCE with said southwest right-of-way line of Horizon drive the following courses and distances;

Along said curve to the left, with a central angle of $01^{\circ}35'26''$ and an arc distance of 14.17-feet to a $\frac{1}{2}$ -inch iron rebar with a cap (illegible) found for the beginning of a compound curve to the left, with a radius of 576.50-feet, and a chord which bears South $41^{\circ}42'06''$ East, a distance of 70.67-feet;

Along said curve to the left, with a central angle of 07°01'39" and an arc distance of 70.71-feet to a ¹/₂-inch iron rebar with a cap (illegible) found for corner;

South 45°16'48" East, a distance of 17.37-feet to the POINT OF BEGINNING and containing 0.705-acres (30,690 square-feet) of land.

TRACT 2: All that certain 0.463-acre tract of land in the Edward Teal Survey, Abstract No. 207, Rockwall

Legal Description and Location Map

County, Texas and being Lots 1, 2, 3 and 4, Block 3 of George Morton Estate, an addition to the City of Rockwall, recorded in Cabinet A, Slide 47B of the Plat Records of said county, and being part of the tract of land described in a Warranty Deed to Culpepper/Spatex Joint Venture, recorded in Volume 209, Page475 of the Deed Records of said county, and being more particularly described by metes and bounds as follows:

BEGINNING at a ½-inch iron rebar with a cap stamped "RPLS 6484" set for the west corner of said Lot 2, Block 3, and at the intersection of a 20 foot wide easement, recorded in said addition, from which a ½-inch iron rebar with a cap stamped "RPLS 5034" found bears North 73°52'22" West a distance of 22.02-feet and a 5/8 inch iron rebar with a cap stamped "Sam Inc" found bears North 88°48'34"East, a distance of 27.56feet;

THENCE North 43°50'43" East, with the northwest line of said Lot 1 and Lot 2, Block 3 and the southeast line of the 20-foot-wide easement, a distance of 131.01-feet to a ½-inch iron rebar with a cap stamped "RPLS 6484" set for the north corner of said Lot 1, Block 3 and the west corner of Lot 2, Block 1 of said addition;

THENCE South 45°21'44" East, with the northeast line of said Lot 1 and Lot 4, Block 3 and the southwest line of said Lot 2, Block 1 and Lot 3, Block 1 of said addition, a distance of 154.01-feet to a ½-inch iron rebar with a cap stamped "RPLS 6484" set for the east corner of said Lot 4, Block 3, the south corner of said Lot 3, Block 1 and in the northwest line of a 40 foot wide easement as recorded in said addition;

THENCE South 43°50'43" West, with the southeast line of said Lot 3 and Lot 4 Block 3 and said northwest line of said 40 foot wide easement, a distance of 131.01feet to a ½-inch iron rebar with a cap stamped "RPLS 6484" set for the south corner of said Lot 3, Block 3 and at the intersection of said northwest line of the 40 foot wide easement and the northeast line of said 20 foot wide easement;

THENCE North 45°21'44" West, with the southwest line of said Lot 2 and Lot 3, Block 3, and the northeast line of said 20-feet wide easement, a distance of 154.01-feet to the *POINT OF BEGINNING* and containing 0.463-acres (20,176 square-feet) of land.

Parcel 2

All that certain 0.160-acre tract of land in the Edward Teal Survey, Abstract No. 207,Rockwall County, Texas and being Lot 1 and part of Lot 4, Block 6 of George Morton Estate, an addition to the City of Rockwall, recorded in Cabinet A, Slide 47B of the Plat Records of said county, and being same 0.160-acre tract of land described a General Warranty Deed to Mark R. Carson, recorded in Instrument Number 2008-00394439 of the Official Public Records of said county, and being more particularly described by metes and bounds as follows:

BEGINNING at a ½-inch iron rebar with a cap stamped "RPLS 6484" set for the east corner of said 0.160acre tract, in the northeast line of said Lot 4, Block 6, the southwest line of Lot 3, Block 4 of said addition and in the northwest right-of-way line of Summer Lee Drive, a variable width public right-of-way, from which a ½-inch iron rebar with a cap (illegible) found in said northwest right-of-way line bears South45°23'07" East, a distance of 38.12-feet;

THENCE with the southeast line of said 0.160-acre tract and said northwest right-of-way line, the following courses and distances;

South 49°50'10" West, a distance of 25.57-feet to a ½-inch iron rebar with a cap stamped "RPLS 5034" found for corner;

North 45°40'41" West, a distance of 20.93-feet to a ½-inch iron rebar with a cap stamped "RPLS 6484" set for corner in the southeast line of said Lot 1, Block 6 and the northwest line of said Lot 4, Block 6;

South 44°13'18" West, a distance of 39.98-feet to a ½-inch iron rebar with a cap stamped "RPLS 6484" set for the south corner of said 0.160-acre tract, the south corner of said Lot 1, Block 6, the west corner

Legal Description and Location Map

of said Lot 4, Block 6 the north corner of Lot 3, Block 6 of said addition, the east corner of Lot 2, Block 6 of said addition, and the east corner of a called 0.18-acre tract described in a General Warranty Deed to Allen Anderson, recorded in Instrument No. 2008-00394440 of said Official Public Records;

THENCE North 45°21'44" West, with the southwest line of said 0.160-acre tract, the southwest line of said Lot 1, Block 6, the northeast line of said 0.18-acre tract, and the northeast line of said Lot 2, Block 6, passing at a distance of 77.43-feet, a 1/2inch iron rebar with a cap stamped "RPLS 6484" set for the west corner of said Lot 1, Block 6, the north corner of said Lot 2, Block 6 and in the southeast line of a 40foot wide easement, recorded in said addition, in all, a total distance of 97.43-feet to the west corner of said 0.160-acre tract, the north corner of said 0.18-acre tract and in the center of said 40 foot wide easement;

THENCE North 43°50'43" East, with the center of said 40-foot-wide easement, a distance of 65.51-feet to the north corner of said 0.160-acre tract;

THENCE South 45°23'21" East, with the northeast line of said 0.160-acre tract, passing at a distance of 20.00-feet, a ½-inch iron rebar with a cap stamped "RPLS 6484" set for the north corner of said Lot 1, Block 6, the west corner of said Lot 2, Block 4 of said addition, continuing with said northeast line of the 0.160-acre tract, the northeast line of said Lot 1 and Lot 4, Block 6, and the southwest line of said Lot 2 and Lot 3, Block 4, in all, a total distance of 121.30-feet to the *POINT OF BEGINNING* and containing 0.160-acres (6,964 square-feet) of gross area, 0.130-acres (5,654 square-feet) of net area of land.

Parcel 3

All that certain 0.175-acre tract of land in the Edward Teal Survey, Abstract No. 207,Rockwall County, Texas and being Lot 2 and part of Lot 3, Block 6 of George Morton Estate, an addition to the City of Rockwall, recorded in Cabinet A, Slide 47B of the Plat Records of said county, and being a called 0.18-acre tract of land described a General Warranty Deed to Allen Anderson, recorded in Instrument No. 2008-00394440 of the Official Public Records of said county, and being more particularly described by metes and bounds as follows:

BEGINNING at a ½-inch iron rebar with a cap stamped "RPLS 5034" found for the south corner of said 0.18-acre tract, in the southwest line of said Lot 3, Block 6 and in the northwest right-of-way line of Summer Lee Drive, a variable width public right-of-way, from which a ½-inch iron rebar with a cap stamped "RPLS 5034" found in said right-of-way bears South 45°21'27" East, a distance of 19.89-feet;

THENCE North 45°21'27" West, with the southwest line of said 0.18-acre tract, said southwest line of Lot 3, Block 6 and, in said northwest right-of-way line, passing at a distance of 43.01-feet, a ½-inch iron rebar with a cap stamped "RPLS 6484" set for the south corner of said Lot 2, Block 6, the west corner of said Lot 3, Block 6 and the west corner of Lot 1, Block 8 of said addition, departing said northwest right-of-way line and continuing with said southwest line of the 0.18-acre tract, the southwest line of said Lot 2, Block 6 and the northwest line of said Lot 1, Block 8, passing at a distance of 119.67-feet, a ½-inch iron rebar with a cap stamped "RPLS 6484" set for the west corner of said Lot 2, Block 6, the north corner of said Lot 1, Block 8, passing at a distance of 119.67-feet, a ½-inch iron rebar with a cap stamped "RPLS 6484" set for the west corner of said Lot 2, Block 6, the north corner of said Lot 1, Block 8 and in the southeast line of a 40 foot wide easement recorded in said addition, continuing with said southwest line of the 0.18-acre tract, in all, a total distance of 139.67-feet to the west corner of said 0.18-acre tract and in the center of said 40 foot wide easement;

THENCE North 43°50'43" East, with the northwest line of said 0.18-acre tract and in the center of said 40 food wide easement, a distance of 65.50-feet to the north corner of said 0.18-acre tract and the west corner of a called 0.160-acre tract of land described a General Warranty Deed to Mark R. Carson, recorded in Instrument Number 2008-00394439 of said Official Public Records;

THENCE South 45°21'44" East, with the northeast line of said 0.18-acre tract and the southwest line of said 0.160-acre tract, passing at a distance of 20.00-feet, a ½-inch iron rebar with a cap stamped "RPLS 6484" set for the north corner of said Lot 2, Block 6 and the west corner of said Lot 1, Block 6, continuing with said northeast line of the 0.18-acre tract, the northeast line of said Lot 2, Block 6, said southwest line of the 0.160-acre tract and the southwest line of said Lot 1, Block 6, in all, a total distance of 97.43-feet to

Legal Description and Location Map

a ½-inch iron rebar with a cap stamped "RPLS 6484" set for the west corner of said 0.18-acre tract, the west corner of said Lot 2, Block 6, the south corner of said 0.160-acre tract, the south corner of said Lot 1, Block 6 and, in said northwest right-of-line of Summer Lee Drive;

THENCE with the southeast line of said 0.18-acre tract and said northwest right-of-way line, the following courses and distances;

South 44°13'18" West, a distance of 19.50-feet to a ½-inch iron rebar with a cap stamped "RPLS 5034" found for corner;

South 09°43'47" East, a distance of 46.51-feet to a ½-inch iron rebar with a cap stamped "RPLS 5034" found for corner;

South 29°14'41" West, a distance of 19.61-feet to the *POINT OF BEGINNING* and containing 0.175-acres (7,635 square-feet) of gross area and 0.145-acres (6,325 square-feet) of net area of land.

Parcel 4

All that certain 0.230-acre tract of land in the Edward Teal Survey, Abstract No. 207, Rockwall County, Texas and being Lots 1 and 2, Block 8 of George Morton Estate, an addition to the City of Rockwall, recorded in Cabinet A, Slide 47B of the Plat Records of said county, and being more particularly described by metes and bounds as follows:

BEGINNING at a ½-inch iron rebar with a cap stamped "RPLS 5034" found for the south corner of said Lot 2, Block 8, the west corner of Lot 3, Block 8 of said addition, the east corner of Lot 1, Block 10 of said addition and the north corner of Lot 4,Block 8 of said addition, from which, a ½-inch iron rebar with a cap stamped "RPLS5034" found bears South 45°21'46" East, a distance of 63.39-feet;

THENCE North 45°21'46" West, with the southwest line of said Lot 2, Block 8 and the northeast line of said Lot 1, Block 10, a distance of 76.12-feet to a ½-inch iron rebar with a cap stamped "RPLS 6484" set for the west corner of said Lot 2, Block 8,the north corner of said Lot 1, Block 10 and in the southeast line of a 40 foot wide easement recorded in said addition;

THENCE North 43°50'43" East, with the northwest line of said Lot 1 and Lot 2 Block 8 and said southeast line of the 40 foot wide easement, a distance of 130.96feet to a ½-inch iron rebar with a cap stamped "RPLS 6484" set for the north corner of said Lot 1, Block 8, the west corner of Lot 2, Block 6 of said addition and in the southwest line of a called 0.18-acre tract of land described a General Warranty Deed to Allen Anderson, recorded in Instrument No. 2008-00394440 of the Official Public Records of said county;

THENCE South 45°21'27" East, with the northeast line of said Lot 1, Block 8, the southwest line of said Lot 2, Block 6 and said southwest line of the 0.18-acre tract, a distance of 76.66-feet to a ½-inch iron rebar with a cap stamped "RPLS 6484" set for the east corner of said Lot 1, Block 8, the south corner of said Lot 2, Block 6, the west corner of Lot 3, Block 6 of said addition and the north corner of said Lot 4, Block 8, from which a ½-inch iron rebar with a cap stamped "RPLS 5034" found for the south corner of said 0.18-acre tract and in the northwest right-of-way line of Summer Lee Drive, a variable width public right-of-way bears South 45°21'27" East, a distance of 43.01-feet;

THENCE South 44°04'51" West, with the southeast line of said Lot 1 and Lot 2, Block 8 and the northwest line of said Lot 3 and Lot 4, Block 8, passing at a distance of 114.25-feet, a ½-inch iron rebar found, in all, a total distance of 130.95feet to the POINT OF BEGINNING and containing 0.230-acres (10,002 square-feet) of land.

Parcel 5

All that certain 1.245-acre tract of land in the Edward Teal Survey, Abstract No. 207, Rockwall County, Texas and being Lots 1, 3 and 4, and part of Lot 2 Block 5, Lots 3 and 4 and part of Lot 2, Block 7 and Lots 1, 2, 3 and 4, Block 9 of George Morton Estate, an addition to the City of Rockwall, recorded in Cabinet A,

Legal Description and Location Map

Slide 47B of the Plat Records of said county, and being all of the tract of land described in a General Warranty Deed to Dimensions Real Estate Services, recorded in Instrument No.2011-00451974 of the Official Public Records of said county, and being more particularly described by metes and bounds as follows:

BEGINNING at a ½-inch iron rebar with a cap stamped "RPLS 6484" set for the west corner of Lot 2, Block 9, the north corner of Lot 1, Block 11 of said addition, and in the southwest line of a 20 foot wide easement recorded in said addition;

THENCE North 43°50'43" East, with the northwest lines of said Lot 1 and Lot 2, Block 9 and Lot 2, Block 7 and said southeast line of the 20 foot wide easement, a distance of 135.22-feet to a ½-inch iron rebar with a cap stamped "RPLS 6484" set for corner in the northwest line of said Lot 2, Block 7 and in the south right-of-way line of Pinnacle Way, a 58 foot wide public right-of-way, from which a ½-inch iron rebar found at the intersection of said south right-of-way line of Pinnacle Way and the east right-of-way line of Sunset Ridge Drive, a variable width public right-of-way bears South 72°49'03" West, a distance of 184.95-feet;

THENCE North 72°49'03" East, with said south right-of-way line of Pinnacle Way, a distance of 69.48-feet to a ½-inch iron rebar with a cap stamped "RPLS 5034" found for corner in the northeast line of said Lot 2, Block 9;

THENCE South 45°37'46" East, continuing with said south right-of-way line of Pinnacle Way and with the northeast line of said Lot 2, Block 9, a distance of 42.61-feet to a ½-inch iron rebar with a cap stamped "RPLS 5034" found for the east corner of said Lot 2, Block 9, the north corner of said Lot 3, Block 9 and the west corner of said Lot 4, Block 7;

THENCE North 44°12'16" East, continuing with said south right-of-way line of Pinnacle Way and with the northwest line of said Lot 4, Block 7, a distance of 65.39feet to a 5/8 inch iron rebar with a cap stamped "Maddox" found for the north corner of said Lot 4, Block 7, the west corner of said Lot 3, Block 7, the south corner of said Lot 2, Block 7, and the east corner of the terminus of said Pinnacle Way;

THENCE North 45°28'03" West, with the east right-of-way line of said Pinnacle Way and the southwest line of said Lot 2, Block 7, a distance of 41.44-feet to a 5/8-inch iron rebar with a cap stamped "Maddox" found in said east right-of-way line of Pinnacle Way;

THENCE North 17°34'51" West, departing said southwest line of said Lot 2, Block 7 and continuing with said east right-of-way line of Pinnacle Way, passing at a distance of 28.13-feet to the north corner of the terminus of said Pinnacle Way, in all, a total distance of 40.12-feet to a ½-inch iron rebar with a cap stamped "RPLS6484" set in the northwest line of said Lot 2, Block 5 and in the southeast line of a20 foot wide easement recorded in said addition;

THENCE North 43°50'43" East, with the northwest lines of said Lot 1 and Lot 2, Block 5 and said southeast line of the 20 foot wide easement, a distance of 112.80feet to a ½-inch iron rebar with a cap stamped "RPLS 6484" set for the north corner of said Lot 1, Block 5 and the intersection of said southeast line of the 20 foot wide easement and the southwest line of another 20 foot wide easement recorded in said addition, from which a 5/8 inch iron rebar with a cap stamped "Sam Inc" bears North 44°39'37" West, a distance of 19.25-feet;

THENCE South 45°21'44" East, with the northwest lines of said Lot 1 and Lot 4, Block 5 and said southwest line of the 20 foot wide easement, a distance of 154.01-feet to a ½-inch iron rebar with a cap stamped "RPLS 6484" set for the west corner of said Lot 4, Block 5 and the intersection of said southwest line of the 20 foot wide easement and the northwest line of a 40 foot wide easement recorded in said addition;

THENCE South 43°50'43" West, with the southeast lines of said Lots 3 and 4, Block 5, Lots 3 and 4, Block 7 and Lots 3 and 4, Block 9 and said northwest line of the 40 foot wide easement, a distance of 393.33-feet to a ½-inch iron rebar with a cap stamped "RPLS 6484" set for the south corner of said Lot 3, Block 9 and the east corner of said Lot 4, Block 11 of said addition, from which a ½-inch iron rebar found bears South

Legal Description and Location Map

45°25'13" East, a distance of 18.07-feet;

THENCE North 45°25'13" West, with the southwest lines of said Lots 2 and 3, Block 9 and the northwest lines of said Lots 1 and 4, Block 11, passing at a distance of 78.94-feet, a ½-inch iron rebar with a cap stamped "RPLS 5034" found for the west corner of said Lot 3, Block 9, the south corner of said Lot 2, Block 9, the east corner of said Lot 1, Block 11, and the north corner of said Lot 4, Block 11, in all, a total distance of 154.01-feet to the *POINT OF BEGINNING* and containing 1.245-acres (54,217 square-feet) of land.

Exhibit 'A': Legal Description and Location Map

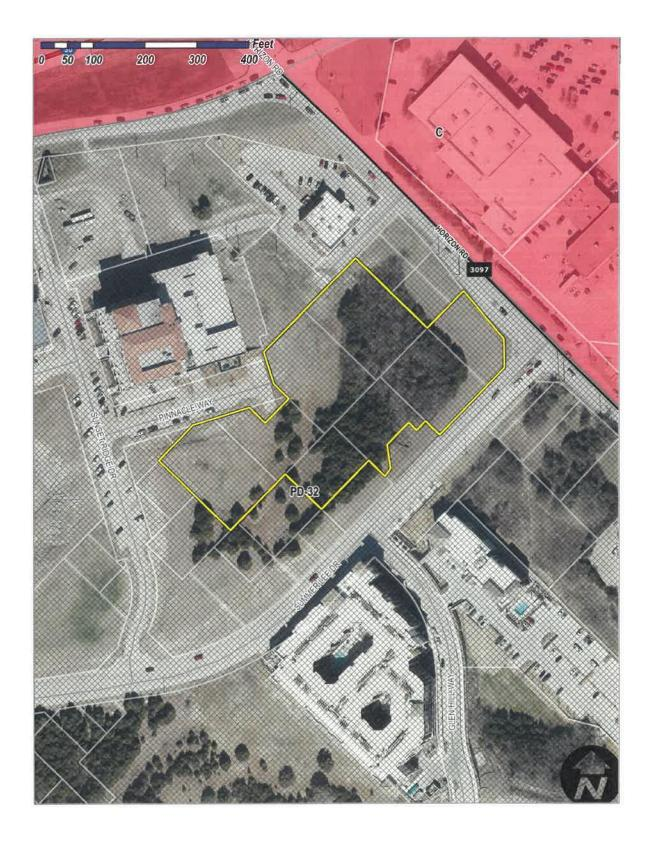


Exhibit 'B': Concept Plan

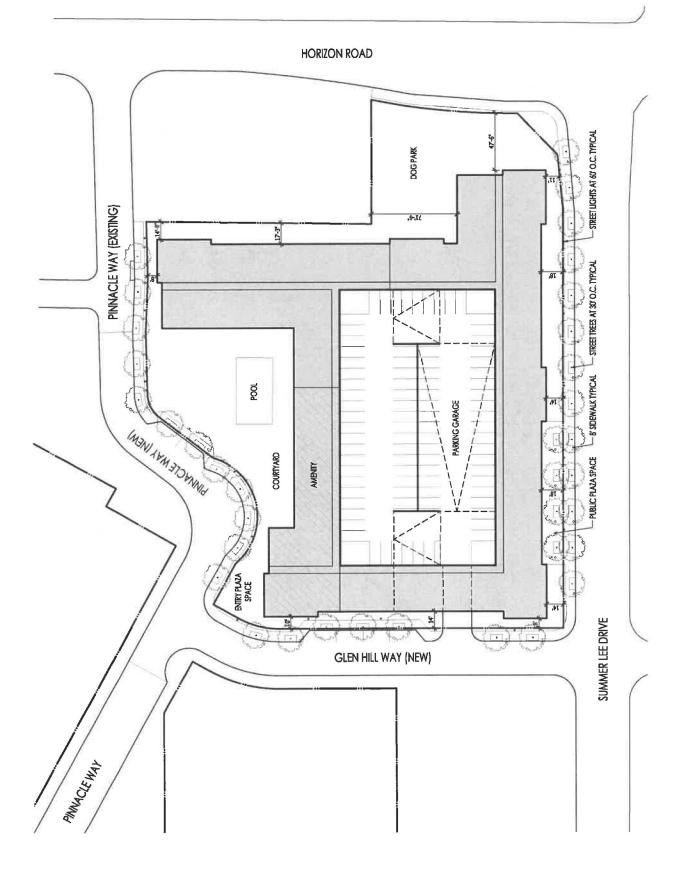


Exhibit 'C': Conceptual Building Elevations



Z2022-024: PD Development Plan for PD-32 Ordinance No. 22-36; PD-32

Page 12

Exhibit 'C': Conceptual Building Elevations



CITY OF ROCKWALL

ORDINANCE NO. <u>23-XX</u>

AN ORDINANCE OF THE CITY COUNCIL OF THE CITY OF ROCKWALL. TEXAS, AMENDING PLANNED DEVELOPMENT DISTRICT 32 (PD-32) [ORDINANCE NO. 17-22] AND THE UNIFIED DEVELOPMENT CODE [ORDINANCE NO. 20-02] OF THE CITY OF ROCKWALL, AS HERETOFORE AMENDED, SO AS TO APPROVE A PD DEVELOPMENT PLAN FOR A CONDOMINIUM BUILDING ON A 3.59-ACRE TRACT OF LAND IDENTIFIED AS LOTS 1 & 2, BLOCK 1; LOTS 1, 2, 3, & 4, BLOCK 2; LOTS 1, 2, 3, & 4, BLOCK 3; LOTS 1, 2, 3, & 4, BLOCK 5; LOTS 1 & 2 AND A PORTION OF LOTS 3 & 4, BLOCK 6; LOTS 2, 3, & 4, BLOCK 7; LOTS 1 & 2, BLOCK 8; AND LOTS 1, 2, 3. & 4. BLOCK 9. MOTON ADDITION. CITY OF ROCKWALL. ROCKWALL COUNTY, TEXAS AND MORE FULLY DESCRIBED AND DEPICTED HEREIN BY EXHIBIT 'A'; PROVIDING FOR SPECIAL CONDITIONS; PROVIDING FOR A PENALTY OF FINE NOT TO EXCEED THE SUM OF TWO THOUSAND DOLLARS (\$2,000.00) FOR EACH OFFENSE; PROVIDING FOR A SEVERABILITY CLAUSE; PROVIDING FOR A REPEALER CLAUSE; PROVIDING FOR AN EFFECTIVE DATE.

WHEREAS, the City has received a request from Asher Hamilton on behalf of RIV Properties; Alvin Moton Jr.; James Moton; Debra Heard; Beulah Robertson; Tony Moton; and Kathy Moton for the approval of a *PD Development Plan* for a 176-unit, condominium building to be situated within the *Hillside Mixed-Use Subdistrict* and the *Horizon/Summer Lee*, on a 3.95-acre tract of land identified as Lots 1 & 2, Block 1; Lots 1, 2, 3, & 4, Block 2; Lots 1, 2, 3, & 4, Block 3; Lots 1, 2, 3, & 4, Block 5; Lots 1 & 2 and a portion of Lots 3 & 4, Block 6; Lots 2, 3, & 4, Block 7; Lots 1 & 2, Block 8; and Lots 1, 2, 3, & 4, Block 9, Moton Addition, City of Rockwall, Rockwall County, Texas and more fully described and depicted in *Exhibit 'A'* of this ordinance, which hereinafter shall be referred to as the *Subject Property* and incorporated by reference herein; and

WHEREAS, the Planning and Zoning Commission of the City of Rockwall and the governing body of the City of Rockwall in compliance with the laws of the State of Texas and the ordinances of the City of Rockwall have given the requisite notices by publication and otherwise, and have held public hearings and afforded a full and fair hearing to all property owners generally and to all persons interested in and situated in the affected area, and in the vicinity thereof, and the governing body in the exercise of its legislative discretion, has concluded that Planned Development District 32 (PD-32) [Ordinance No. 17-22] and the Unified Development Code [Ordinance No. 20-02] should be amended as follows:

NOW, THEREFORE, BE IT ORDAINED BY THE CITY COUNCIL OF THE CITY OF ROCKWALL, TEXAS:

SECTION 1. That the approval of this ordinance shall supersede Ordinance No. 22-10; and,

SECTION 2. That Planned Development District 32 (PD-32) [*Ordinance No. 17-22*] and the Unified Development Code [*Ordinance No. 20-02*], as heretofore amended, shall be further amended by adopting this *PD Development Plan* and amending the official zoning map of the City of Rockwall for the *Subject Property*; and,

SECTION 3. That development of the Subject Property shall generally be in accordance with

the *Concept Plan*, depicted in *Exhibit 'B'* of this ordinance, attached hereto and incorporated herein by reference as *Exhibit 'B'*, which is deemed hereby to be a condition of approval of the amended zoning classification for the *Subject Property*; and,

SECTION 4. That development of the *Subject Property* shall generally be in accordance with the *Conceptual Building Elevations*, depicted in *Exhibit* 'C' of this ordinance, attached hereto and incorporated herein by reference as *Exhibit* 'C', which is deemed hereby to be a condition of approval of the amended zoning classification for the *Subject Property*; and,

SECTION 5. That the *Subject Property* shall be used only in the manner and for the purposes provided for in Planned Development District 32 (PD-32) [*Ordinance No. 17-22*], the Unified Development Code [*Ordinance No. 20-02*], and in compliance with the following conditions and requirements:

- (1) The development of the subject property shall generally conform to the *Concept Plan* depicted in *Exhibit 'B'* of this ordinance.
- (2) The development of the subject property shall generally conform to the proposed *Conceptual Building Elevations* depicted in *Exhibit* 'C' of this ordinance and to the design guidelines contained in *Resolution No. 10-40*.
- (3) The proposed condominium building shall not contain more than 176 urban residential units.
- (4) All building materials and color schemes proposed for this development should conform to the requirements stipulated by Planned Development District 32 (PD-32) [*as amended*].
- (5) A 20-foot landscape buffer along Horizon Road [*FM-3097*] shall be provided that includes two (2) canopy and four (4) accent trees per 100-linear feet, and a generally continuous berm and evergreen shrub row.
- (6) Prior to the issuance of a building permit the applicant shall submit and seek approval for a detailed *PD Site Plan* that demonstrates compliance with all applicable standards of Planned Development District 32 (PD-32) [*as amended*] and with the requirements approved in this ordinance.
- (7) All buildings throughout the development shall be constructed with a consistent design scheme, incorporate four (4) sided architecture that creates an entry appearance on all four (4) sides, and be approved by the Architectural Review Board (ARB) at the time of the PD Site Plan.

SECTION 6. That any person, firm, or corporation violating any of the provisions of this ordinance shall be deemed guilty of a misdemeanor and upon conviction shall be punished by a penalty of fine not to exceed the sum of *Two Thousand Dollars* (\$2,000.00) for each offense and each and every day such offense shall continue shall be deemed to constitute a separate offense;

SECTION 7. That if any section, paragraph, or provision of this ordinance or the application of that section, paragraph, or provision to any person, firm, corporation or situation is for any reason judged invalid, the adjudication shall not affect any other section, paragraph, or provision of this ordinance or the application of any other section, paragraph or provision to any other person, firm, corporation or situation, nor shall adjudication affect any other section, paragraph, or provision of the Unified Development Code, and the City Council declares that it would have adopted the valid portions and applications of the ordinance without the invalid parts and to this end the provisions

for this ordinance are declared to be severable;

SECTION 8. The standards in this ordinance shall control in the event of a conflict between this ordinance and any provision of the Unified Development Code or any provision of the City Code, ordinance, resolution, rule, regulation, or procedure that provides a specific standard that is different from and inconsistent with this ordinance. References to zoning district regulations or other standards in the Unified Development Code (including references to the *Unified Development Code*), and references to overlay districts, in this ordinance or any of the Exhibits hereto are those in effect on the date this ordinance was passed and approved by the City Council of the City of Rockwall, Texas;

SECTION 9. That this ordinance shall take effect immediately from and after its passage;

PASSED AND APPROVED BY THE CITY COUNCIL OF THE CITY OF ROCKWALL, TEXAS, THIS THE 6TH DAY OF FEBRUARY, 2023.

Kevin Fowler, Mayor

ATTEST:

Kristy Teague, City Secretary

APPROVED AS TO FORM:

Frank J. Garza, City Attorney

1st Reading: <u>January 17, 2023</u> 2nd Reading: *February* 6, 2023

Legal Description and Location Map

BEING a tract of land situated in the E. Teal Survey, Abstract No. 207, City of Rockwall, Rockwall County, Texas, being a portion of that tract of land described as George Morton Estate, an addition to the City of Rockwall, Rockwall County, Texas, according to the plat thereof recorded in Cabinet A, Slide 47, Plat Records, Rockwall County, Texas, same being more particularly described by metes and bounds as follows;

BEGINNING at a 1/2 inch iron rod found with yellow plastic cap stamped "TXHS" for the intersection of the east corner of Pinnacle Way (called 44' right-of-way) and the southwest right-of-way line of Horizon Road (variable width right-of-way);

THENCE along the said southwest right-of-way line of Horizon Road the following bearings and distances;

THENCE South 44 degrees 18 minutes 46 seconds East, a distance of 96.72 feet to a 1/2 inch iron rod found with yellow plastic cap stamped "TXHS" for an ell corner;

THENCE South 44 degrees 47 minutes 34 seconds West, a distance of 0.17 feet to a 1/2 inch iron rod found with yellow plastic cap stamped "TXHS" for an ell corner, same being the start of a tangent curve to the right having a radius of 489.50 feet a delta angle of 10 degrees 20 minutes 09 seconds and a chord bearing and distance of South 38 degrees 37 minutes 33 seconds East 88.18 feet;

THENCE with the curve to the right, an arc distance of 88.30 feet to a 1/2 inch iron rod set with yellow plastic cap stamped "TXHS" for the end of said curve, same being the start of a tangent curve to the left having a radius of 510.50 feet a delta angle of 05 degrees 00 minutes 25 seconds and a chord bearing and distance of South 35 degrees 45 minutes 12 seconds East 44.60 feet, from which a 1/2 inch iron rod found with yellow plastic cap stamped "WEIR ASSOC" bears North 33 degrees 21 minutes 06 seconds West 1.81 feet;

THENCE with the curve to the left, an arc distance of 44.61 feet to a 1/2 inch iron rod set with yellow plastic cap stamped "WEIR ASSOC." for the end of said curve, same being the start of a tangent curve to the right having a radius of 576.50 feet a delta angle of 07 degrees 02 minutes 15 seconds and a chord bearing and distance of South 41 degrees 46 minutes 32 seconds East 70.77 feet;

THENCE with the curve to the right, an arc distance of 70.81 feet to a 1/2 inch iron rod set with yellow plastic cap stamped "WEIR ASSOC." for the end of said curve;

THENCE South 45 degrees 02 minutes 23 seconds East, a distance of 17.32 feet to a 1/2 inch iron rod set with yellow plastic cap stamped "WEIR ASSOC." for the north corner of a clip corner at the intersection of the present northwest right-of-way line of Summer Lee Drive (variable width right-of-way) and said southwest right-of-way line of Horizon Road;

THENCE South 00 degrees 21 minutes 42 seconds East, along the clip corner transition from said Horizon Road to Summer Lee Drive, a distance of 47.83 feet to a 1/2 inch iron rod set with yellow plastic cap stamped "WEIR ASSOC." for an angle point;

THENCE along the said present northwest right-of-way line of Summer Lee Drive the following bearings and distances;

Legal Description and Location Map

THENCE South 38 degrees 15 minutes 42 seconds West, a distance of 44.82 feet to a 1/2 inch iron rod set with yellow plastic cap stamped "WEIR ASSOC. for an angle point"

THENCE South 43 degrees 56 minutes 20 seconds West, a distance of 539.17 feet to a 1/2 inch iron rod set with yellow plastic cap stamped "TXHS" for corner;

THENCE North 45 degrees 10 minutes 59 seconds West, said present northwest right-of-way line of Summer Lee Drive, passing at a distance of 50.90 feet a 1/2 inch iron rod found with yellow plastic cap stamped "RSCI 5034" for the southeast corner of that tract of land described as Tract 2 in Special Warranty Deed to Olumide Adebowale as recorded in Document No. 2021-0000035046, Official Public Records, Rockwall County, Texas and continuing for a total distance of 63.07 feet to a 1/2 inch iron rod found with yellow plastic cap stamped "RSCI 5034" for the east corner of that tract of land described as Tract 2 in Special Warranty Deed to Olumide Adebowale as recorded in Document No. 2021-000035046, Official Public Records, Rockwall County, Texas and continuing for a total distance of 63.07 feet to a 1/2 inch iron rod found with yellow plastic cap stamped "RSCI 5034" for the east corner of that tract of land described as Tract 2 in Special Warranty Deed to Olumide Adebowale as recorded in Document No. 2021-0000034977, Official Public Records, Rockwall County, Texas;

THENCE North 45 degrees 30 minutes 04 seconds West, along the northeast line of said Olumide Adebowale tracts, a distance of 97.78 feet to a 1/2 inch iron rod set with yellow plastic cap stamped "TXHS" for an ell corner;

THENCE South 43 degrees 34 minutes 18 seconds West, along the northwest line of said Adebowale 2021-0000035046 tract, a distance of 20.05 feet to a 1/2 inch iron rod found with yellow plastic cap stamped "RSCI 5034" for the east corner of that tract of land described in General Warranty Deed to Olumide Adebowale as recorded in Document No. 2021-0000015472, Official Public Records, Rockwall County, Texas;

THENCE North 45 Degrees 27 minutes 27 seconds West, along the northeast line of said Adebowale 2021-0000015472 tract, passing at a distance of 96.96 feet the north corner of said Adebowale 2021-0000015472 tract, same being the east corner of that tract of land described in General Warranty Deed to City of Rockwall as recorded in Document No. 2011-0000451634, Official Public Records, Rockwall County, Texas, and continuing for a total distance of 172.17 feet to a 1/2 inch iron rod found with yellow plastic cap stamped "TXHS" in the southeast line of that tract of land described in General Warranty Deed to RIV Rockwall LLC as recorded in Document No. 2011-0000342870, Official Public Records, Rockwall County, Texas;

THENCE North 43 degrees 56 minutes 50 seconds East, along the southeast line of RIV ROCKWALL LLC tract 2011-0000342870, a distance of 135.24 feet to a 1/2 inch iron rod found with yellow plastic cap stamped "TXHS" in the southeast right-of-way line of Pinnacle Way (called 58' right-of-way);

THENCE North 72 degrees 48 minutes 50 seconds East, along the said southeast right-of-way line of Pinnacle Way, a distance of 69.59 feet to a 1/2 inch iron rod found with yellow plastic cap stamped "RSCI 5034";

THENCE North 45 degrees 47 minutes 44 seconds East, traversing said Pinnacle Way, a distance of 65.45 feet to a 5/8 inch iron rod found with orange plastic cap stamped "MADDOX 5403" for an angle corner;

THENCE North 17 degrees 11 minutes 07 seconds West, along the northeast end of said Pinnacle way,

Legal Description and Location Map

passing a 5/8 inch iron rod found at a distance of 28.53 feet for the northeast corner of said Pinnacle Way, same being the east corner of Lot 6, Block A, Harbor District Addition, an addition to the City of Rockwall, Rockwall County, Texas, according to the plat thereof recorded in Document No. 20210000005570, Plat Records, Rockwall County, Texas, and continuing along the south northeast line of said Lot 6, Block A for a total distance of 40.12 feet to a 1/2 inch iron rod found for the south corner of the remainder of that tract of land described in General Warranty Deed to City of Rockwall recorded in Volume 4324, Page 290, Deed Records, Rockwall, County, Texas;

THENCE North 17 degrees 03 minutes 53 seconds West, continuing along the south northeast line of said Lot 6, Block A, a distance of 24.13 feet to a 1/2 inch iron rod found with red plastic cap stamped "RDS";

THENCE North 43 degrees 53 minutes 04 seconds East, along the southeast line of said City of Rockwall remainder tract, a distance of 39.31 feet to a 1/2 inch iron rod set with yellow plastic cap stamped "TXHS" for an angle point;

THENCE North 08 degrees 59 minutes 31 seconds West, traversing said City of Rockwall remainder tract, a distance of 18.52 feet to a 1/2 inch iron rod set with yellow plastic cap stamped "TXHS" for the start of a tangent curve to the right having a radius of 75.00 feet a delta angle of 52 degrees 59 minutes 15 seconds and a chord bearing and distance of North 17 degrees 30 minutes 06 seconds East 66.92 feet;

THENCE along said curve to the right, continuing to traverse said City of Rockwall remainder tract, an arc distance of 69.36 feet to a 1/2 inch iron rod set with yellow plastic cap stamped "TXHS" for the end of said curve;

THENCE North 43 degrees 59 minutes 44 seconds East, continuing to traverse said City of Rockwall remainder tract, a distance of 68.22 feet to a 1/2 inch iron rod set with yellow plastic cap stamped "TXHS" for the south corner of Lot 4, Block A, Briscoe / Hillcrest Addition, an addition to the City of Rockwall, Rockwall County, Texas, according to the plat thereof recorded in Cabinet J, Slide 279, Plat Records, Rockwall County, Texas;

THENCE South 46 degrees 00 minutes 16 seconds East along the northeast line of said City of Rockwall remainder tract, along the southwest end of Pinnacle Way, a distance of 44.37 feet to a 1/2 inch iron rod set with yellow plastic cap stamped "TXHS" for the south corner of said Pinnacle Way at the northwest line of the northwest 20' easement of the George Morton Estate plat;

THENCE North 43 degrees 53 minutes 04 seconds East, along the southeast line of said Pinnacle Way, a distance of 191.23 feet to the POINT OF BEGINNING and containing 221,408 square feet of 5.083 acres of land more or less.

Z2022-058: PD Development Plan for PD-32 Page 6 Ordinance No. 23-XX; PD-32

Exhibit 'A': Legal Description and Location Map

<u>Legal Description</u>: Lots 1 & 2, Block 1; Lots 1, 2, 3, & 4, Block 2; Lots 1, 2, 3, & 4, Block 3; Lots 1, 2, 3, & 4, Block 5; Lots 1 & 2 and a portion of Lots 3 & 4, Block 6; Lots 2, 3, & 4, Block 7; Lots 1 & 2, Block 8; and Lots 1, 2, 3, & 4, Block 9, Moton Addition

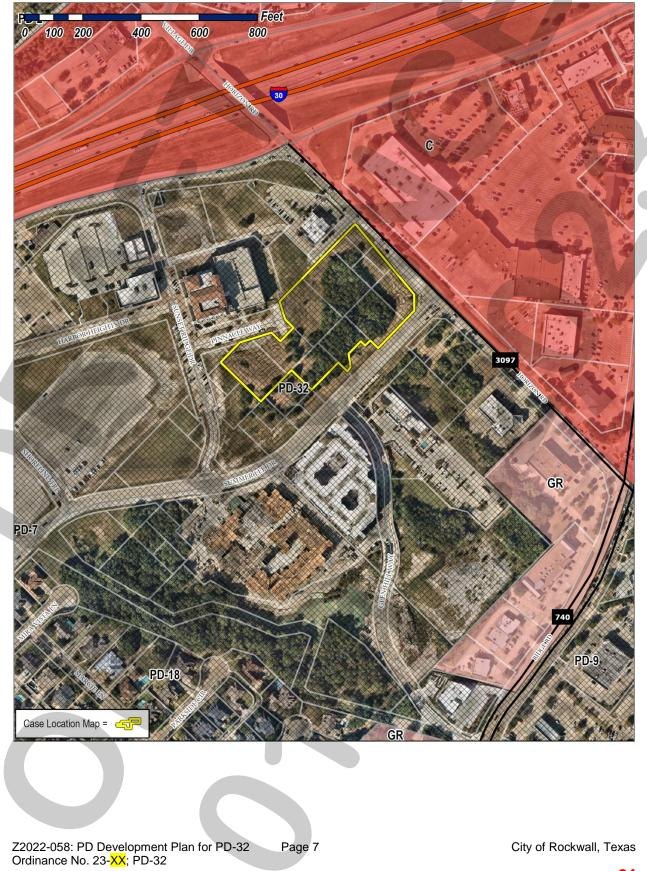
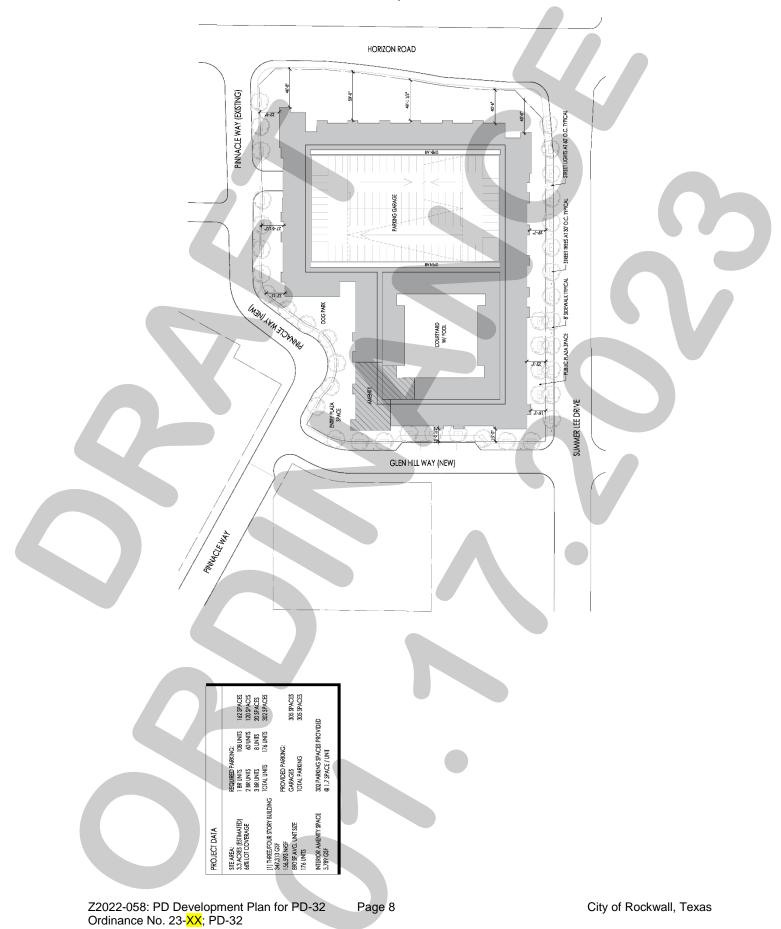


Exhibit 'B': Concept Plan







MEMORANDUM

TO:	Mary Smith, City Manager
CC:	Honorable Mayor and City Council
FROM:	Ryan Miller, Director of Planning and Zoning
DATE:	January 17, 2023
SUBJECT:	Z2022-059; SPECIFIC USE PERMIT FOR A RESTAURANT WITH DRIVE- THROUGH OR DRIVE-IN AT 150 PECAN VALLEY DRIVE

Attachments Memorandum

Summary/Background Information

Hold a public hearing to discuss and consider a request by Dewayne Zinn of Cross Engineering Consultants, Inc. on behalf of Chad Dubose of JCDB Goliad Holdings, LLC for the approval of an **ordinance** for a *Specific Use Permit (SUP)* for a *Restaurant with 2,000 SF or more with a Drive-Through (i.e. Smoothie King)* on a 0.579-acre portion of a larger 2.542-acre parcel of land identified as Lot 1, Block A, Pecan Valley Retail Addition, City of Rockwall, Rockwall County, Texas, zoned Planned Development District 65 (PD-65) for General Retail (GR) District land uses, situated within the North SH-205 Overlay (N. SH-205 OV) District, located at the northwest corner of the intersection of Pecan Valley Drive and N. Goliad Street [*SH-205*], and take any action necessary **(1st Reading)**.

Action Needed

The City Council will need to announce the new public hearing date of February 21, 2023. No further action or motions are required for this case.



CITY OF ROCKWALL CITY COUNCIL MEMORANDUM

PLANNING AND ZONING DEPARTMENT

385 S. GOLIAD STREET • ROCKWALL, TX 75087 PHONE: (972) 771-7745 • EMAIL: PLANNING@ROCKWALL.COM

TO:	Mayor and City Council
DATE:	January 17, 2023
APPLICANT:	Dwayne Zinn; Cross Engineering Consultants, Inc.
CASE NUMBER:	Z2022-059; Specific Use Permit for a Restaurant with Drive-Through or Drive-In at 150 Pecan Valley Drive

On January 10, 2023, the Planning and Zoning Commission -- *at the request of the applicant* -- approved a motion to postpone *Case No. Z2022-059* to the February 14, 2023 Planning and Zoning Commission meeting. The reason for the request was the inability of the applicant to fully address staff's comments by the January 3, 2023 deadline. According to Subsection 02.03, *Procedures for Zoning Applications*, of Article 11, *Development Applications and Review Procedures*, of the Unified Development Code (UDC), "(a) public hearing may be continued by the Planning and Zoning Commission or City Council any time after the public hearing has commenced. The continuation of a public hearing shall be to a specific time and date no later than 30-days from the first or most recent public hearing. A continued public hearing shall be presumed to be held in the same location as the initial public hearing, unless a different location is announced. The announcement of a continuation at a public hearing shall be sufficient notice and no additional notice is required." This means the City Council will need to announce the new public hearing date of *February 21, 2023* for *Case No. Z2022-059*. No further action or motions are required for this case. Should the City Council have any questions, staff will be available at the *January 17, 2023* City Council Meeting.



MEMORANDUM

TO: Mary Smith, City Manager

CC: Honorable Mayor and City Council

FROM: Ryan Miller, Director of Planning and Zoning

DATE: January 17, 2023

Z2022-060; AMENDMENT TO SUBSECTION 02.03(K)(7), SOLAR ENERGYSUBJECT:COLLECTOR PANELS AND SYSTEM, OF ARTICLE 04, PERMISSIBLEUSES, OF THE UDC

Attachments Memorandum Proposed Text Amendment Solar Panel Permits Draft Ordinance

Summary/Background Information

Hold a public hearing to discuss and consider approval of an **ordinance** for a *Text Amendment* to Article 04, *Permissible Uses*, of the Unified Development Code (UDC) [*Ordinance No. 20-02*] for the purpose of making changes to the *Solar Collector Panels and Systems* requirements for residential properties, and take any action necessary (1st Reading).

Action Needed

The City Council is being asked to approve or deny the proposed Text Amendment.



CITY OF ROCKWALL CITY COUNCIL MEMORANDUM

PLANNING AND ZONING DEPARTMENT

385 S. GOLIAD STREET • ROCKWALL, TX 75087 PHONE: (972) 771-7745 • EMAIL: PLANNING@ROCKWALL.COM

то:	Mayor and City Council
	Mary Smith, <i>City Manager</i> Joey Boyd, <i>Assistant City Manager</i>
FROM:	Ryan Miller, Director of Planning and Zoning
DATE:	January 17, 2023
	Z2022-060; Amendment to Subsection 02.03(K)(7), Solar Energy Collector Panels and System, of Article 04, Permissible Uses, of the UDC

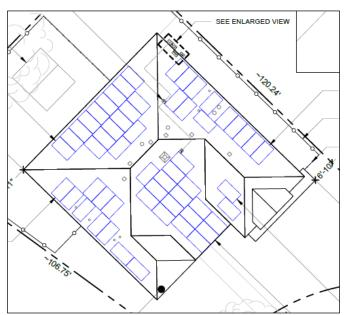
Recently, the City of Rockwall has seen an increased number of building permits for *Solar Energy Collector Panels and Systems*. Since the City of Rockwall started tracking *Solar Energy Collector Panels and Systems* as a separate permit type in 2020, the number of permits has nearly doubled each year with 27 permits being issued in 2020, 64 permits being issued in 2021, and 124 permits being issued in 2022 (*as of November 16, 2022*). More recently, the City received a development application for a Specific Use Permit (SUP) [*Case No. Z2022-045*] requesting to exceed 1,000.00 SF coverage area for *Solar Energy Collector Panels* in a residentially zoned district. In reviewing this case on October 11, 2022, the Planning and Zoning Commission approved a motion to recommend approval of the case to the City Council, and requested that staff review the City's current requirements for *Solar Energy Collector Panels and Systems* and bring back recommendations concerning changes to the ordinance. On November 15, 2022, staff presented their findings to the Planning and Zoning Commission, and the Planning and Zoning Commission directed staff to bring forward a text amendment with the recommendations.

The attached text amendment proposes the following changes to Subsection 02.03(K)(7), Solar Energy Collector Panels and System, of Article 04, Permissible Uses, of the Unified Development Code (UDC):

- (1) Remove the 1,000.00 SF coverage area maximum requirement, and change the coverage area to a scaled percentage of the roof area (*i.e.* 45.00%).
- (2) Add a requirement that *Solar Energy Collector Panels* and *Systems* not be located on accessory buildings or structures in a residentially zoned or used property.
- (3) Adds requirements that addresses *Solar Shingles*, and allows/requires them to be installed on 100.00% of the total roof area less any accent roofing materials (*e.g. metal roofs over gabled windows, porches, entryways, and etcetera*).
- (4) Adds a requirement that allows *Solar Shingles* on accessory structures.

For reference, an example of 45.00% roof coverage (*that meets all applicable codes*) has been provided in *Figure 1*. Staff should note that at the Planning and Zoning Commission's direction, staff has removed all requirements associated with the visibility of *Solar Energy Collector Panels and Systems* from public right-of-way.

To assist the City Council in evaluating the proposed text amendment, staff has provided a breakdown of all building



<u>FIGURE 1</u>: EXAMPLE OF 45% ROOF COVERAGE OF SOLAR ENERGY COLLECTOR PANELS

permits issued for Solar Collector Panels and Systems -- from 2020 to present --, indicating the size (*in square footage*) and the type (*i.e. Solar Collector Panels or Solar Shingles*) of the permitted system. Staff has also included a redlined copy of the proposed changes along with a draft ordinance in the attached packet. In accordance with Subsection 02.04(B) of Article 11, *Development Applications and Review Procedures*, of the Unified Development Code (UDC), staff brought the proposed text amendment to the Planning and Zoning Commission for a recommendation to the City Council, and on January 10, 2023 the Planning and Zoning Commission approved a motion to recommend approval by a vote of 6-0 (*with Commissioner Hustings absent*). In addition, staff has sent out a 15-day notice to the Rockwall Herald Banner in accordance with all applicable state laws and Section 02.03(A)(3) of Article 11, *Development Applications and Review Procedures*, of the Unified Development Code (UDC). Should the Planning and Zoning Commission have any questions staff will be available at the meeting on *January 10, 2023*.

- (7) The antenna will meet all applicable requirements of <u>Subsection 03.06, Antennas</u>.
- (7) Solar Energy Collector Panels and System.
 - (a) Solar energy Energy collector Collector panels Panels installed on a pitched roof shall be of a flat configuration and shall be subject to the following requirements:
 - (1) Solar Energy Collector Panels shall not extend beyond the roofline or eave lines of a roof.
 - (2) Solar Energy Collector Panels shall not exceed more than 45.00% of the total roof area of the primary structure on a residentially zoned or used property.
 - (1)(3) Configuration of Solar Energy Collector Panels on a pitched roof solar energy collector panels shall be a regular quadrangular shape, flat to the roof or integrated with the roof, and aligned with the natural roof edges.
 - (4) The surface of the solar Solar energy Energy collector Collector panel Panel shall not be more than six (6) inches above the surface of the pitched roof.
 - (2)(5) Solar Energy Collector Panels shall not be located on an accessory building or structure of a residentially zoned or used property.
 - (b) Solar Shingles may be installed on a pitched roof; however, Solar Shingles are subject to the following requirements:
 - Solar Shingles shall be installed on 100.00% of the total roof area -- excluding accent roof materials (e.g. metal roofs over gabled windows, porches, entryways, and etcetera) --, and shall not be installed alongside another roof mounted Solar Energy Collector System.
 - (2) Solar Shingles may be located on the primary structure and accessory buildings of a residentially zoned or used property.
 - (b)(c) Solar energy Energy collector Collector panels Panels installed on a flat roof, whether rack-mounted or flat-mounted, shall be screened from public view, and meet the following requirements:-
 - The height of such screening, at the minimum, shall be the height of the solar Solar energy Energy collector Collector panelPanel.
 - (2) The screening may be by a parapet or screening wall replicating the materials of the building.
 - (c)(d) Reflective flare-glare of solar-Solar energy-Energy collector-Collector panels -Panels shall be minimized by the positioning of the solar-Solar collector-Collector panels Panels or by the use of non-glare glazing.
 - (d)(e) Piping, wiring and other mechanical accessories shall be concealed within a roof mounted solar Solar energy collector Collector panelPanel. If some portion of the piping, wiring or other mechanical

accessories cannot be practically concealed then those portions shall be painted so as to blend with the roofing material.

- (e)(f)Ground mounted or pole mounted solar Solar energy Energy collector Collector panels Panels shall be located behind the primary building, and shall be fully screened from public view by a solid screening fence or wall that meets all code requirements of the cityCity of Rockwall.
- (f)(g)The maximum overall height of ground mounted or pole mounted solar-Solar energy Energy collector-Collector panels Panels shall not exceed 12-eight (8) feet.
- (g) In residential zoning districts, the total coverage area of solar energy collector panels shall not exceed 1,000 SF on a single lot.
- (h) Any solar-Solar energy-Energy collector-Collector panels Panels or systems Systems not meeting these requirements, or any installation of solar-Solar energy Energy systems-Systems as the principal use on any property, shall require approval of a Specific Use Permit (SUP).

SECTION 03 | OTHER SPECIAL USE STANDARDS

SUBSECTION 03.01: FARM ANIMALS AND HORSES

- (A) <u>Grazing Animals.</u> In the SF-E and SF-1 Districts, grazing animals 500 pounds or greater, including horses and cattle must have a minimum fenced or enclosed area of 40,000 square feet per animal. Grazing animals of less than 500 pounds, including sheep and goats, must have a minimum fenced or enclosed area of 15,000 square feet per animal.
- (B) <u>Other Animals.</u> An SUP is required for other farm animals, including chickens and swine (except for "potbellied pigs" as defined in Section 6-1, <u>Definitions</u>, of Chapter 6, <u>Animals</u>, of the <u>Municipal</u> <u>Code of Ordinances</u>), and for a reduction in the land area required for grazing farm animals. The city shall not grant a SUP for any farm animal unless it is convinced that the presence of such animals will not injure the use and enjoyment of neighboring properties, including the impact of dust, flies and odor.
- (C) General Conditions. Notwithstanding the conditions above,
 - Ground accumulations of manure shall be collected and properly disposed of so as not to create offensive odors, fly breeding, or in any way pose a health hazard or nuisance to humans and animals;
 - (2) Fences or pens, corrals or similar enclosures shall be of sufficient height and strength to properly retain the animal; and
 - (3) In SF-E and SF-1 Districts, no swine or fowl are permitted, except for *potbellied pigs* as defined in <u>Section 6-1</u>, *Definitions*, of Chapter 6, *Animals*, of the Municipal Code of Ordinances.
 - (4) In the Agricultural District or on unplatted tracts of land of five acres or more, standards for animals are found in <u>Section 6-1</u>, <u>Definitions</u>, of Chapter 6, <u>Animals</u>, of the <u>Municipal Code of</u> <u>Ordinances</u>.

ARTICLE 04 | PERM

- (7) The antenna will meet all applicable requirements of Subsection 03.06, *Antennas*.
- (7) Solar Energy Collector Panels and System.
 - (a) Solar Energy Collector Panels installed on a pitched roof shall be of a flat configuration and shall be subject to the following requirements:
 - (1) Solar Energy Collector Panels shall not extend beyond the roofline or eave lines of a roof.
 - (2) Solar Energy Collector Panels shall not exceed more than 45.00% of the total roof area of the primary structure on a residentially zoned or used property.
 - (3) Configuration of *Solar Energy Collector Panels* on a pitched roof shall be a regular quadrangular shape, flat to the roof or integrated with the roof, and aligned with the natural roof edges.
 - (4) The surface of the Solar Energy Collector Panel shall not be more than six (6) inches above the surface of the pitched roof.
 - (5) Solar Energy Collector Panels shall not be located on an accessory building or structure of a residentially zoned or used property.
 - (b) Solar Shingles may be installed on a pitched roof; however, Solar Shingles are subject to the following requirements:
 - Solar Shingles shall be installed on 100.00% of the total roof area -- excluding accent roof materials (e.g. metal roofs over gabled windows, porches, entryways, and etcetera) --, and shall not be installed alongside another roof mounted Solar Energy Collector System.
 - (2) Solar Shingles may be located on the primary structure and accessory buildings of a residentially zoned or used property.
 - (c) Solar Energy Collector Panels installed on a flat roof, whether rack-mounted or flat-mounted, shall be screened from public view, and meet the following requirements:
 - (1) The height of such screening, at the minimum, shall be the height of the *Solar Energy Collector Panel*.
 - (2) The screening may be by a parapet or screening wall replicating the materials of the building.
 - (d) Reflective glare of *Solar Energy Collector Panels* shall be minimized by the positioning of the *Solar Collector Panels* or by the use of non-glare glazing.
 - (e) Piping, wiring and other mechanical accessories shall be concealed within a roof mounted *Solar Energy Collector Panel*. If some portion of the piping, wiring or other mechanical accessories cannot be practically concealed then those portions shall be painted so as to blend with the roofing material.
 - (f) Ground mounted or pole mounted *Solar Energy Collector Panels* shall be located behind the primary building, and

shall be fully screened from public view by a solid screening fence or wall that meets all code requirements of the City of Rockwall.

- (g) The maximum overall height of ground mounted or pole mounted Solar Energy Collector Panels shall not exceed eight (8) feet.
- (h) Any Solar Energy Collector Panels or Systems not meeting these requirements, or any installation of Solar Energy Systems as the principal use on any property, shall require approval of a Specific Use Permit (SUP).

SECTION 03 | OTHER SPECIAL USE STANDARDS

SUBSECTION 03.01: FARM ANIMALS AND HORSES

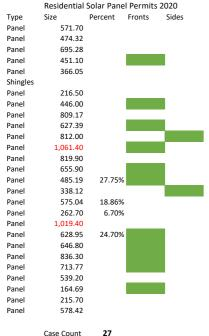
- (A) <u>Grazing Animals.</u> In the SF-E and SF-1 Districts, grazing animals 500 pounds or greater, including horses and cattle must have a minimum fenced or enclosed area of 40,000 square feet per animal. Grazing animals of less than 500 pounds, including sheep and goats, must have a minimum fenced or enclosed area of 15,000 square feet per animal.
- (B) <u>Other Animals.</u> An SUP is required for other farm animals, including chickens and swine (except for "potbellied pigs" as defined in Section 6-1, <u>Definitions</u>, of Chapter 6, <u>Animals</u>, of the <u>Municipal</u> <u>Code of Ordinances</u>), and for a reduction in the land area required for grazing farm animals. The city shall not grant a SUP for any farm animal unless it is convinced that the presence of such animals will not injure the use and enjoyment of neighboring properties, including the impact of dust, flies and odor.
- (C) <u>General Conditions.</u> Notwithstanding the conditions above,
 - Ground accumulations of manure shall be collected and properly disposed of so as not to create offensive odors, fly breeding, or in any way pose a health hazard or nuisance to humans and animals;
 - (2) Fences or pens, corrals or similar enclosures shall be of sufficient height and strength to properly retain the animal; and
 - (3) In SF-E and SF-1 Districts, no swine or fowl are permitted, except for *potbellied pigs* as defined in <u>Section 6-1</u>, <u>Definitions</u>, of Chapter 6, <u>Animals</u>, of the Municipal Code of Ordinances.
 - (4) In the Agricultural District or on unplatted tracts of land of five acres or more, standards for animals are found in <u>Section 6-1</u>, <u>Definitions</u>, of Chapter 6, <u>Animals</u>, of the Municipal Code of Ordinances.

SUBSECTION 03.02: TEMPORARY ACCOMODATION FOR EMPLOYEES, CUSTORMERS AND VISITORS

- (A) Temporary accommodations. Temporary accommodation for employees, customers and visitors may be provided as an ancillary use in commercial zoning districts provided that:
 - (1) Such accommodation is clearly in support of the business operation;
 - (2) No rental of such facilities to the general transient public occurs;

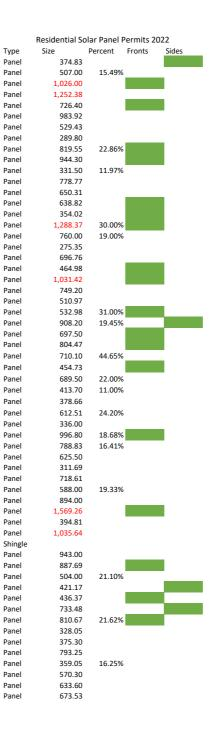
Residential Solar Permits

	2020 (7/8-12/31)	2021	2022 (1/1-11/16)
Case Count	27	64	124
Avg. Size	577.35	556.68	665.78
Avg. %	19.50%	17.63%	20.77%
Over 1,000	2	4	10
Fronts	11	17	34
Sides	2	2	10



Case Count	27
Avg Size	577.35
Avg %	19.50%
Over 1,000	2
Fronts	11
Sides	2

	Residential S	olar Panel I	Permits 20	21
Туре	Size	Percent	Fronts	Sides
Panel	825.66			
Panel	598.02			
Panel	479.65			
Panel	714.00			
Panel	292.90			
Panel	145.00	9.79%		
Panel	470.60			
Panel	752.35			
Panel	306.00			
Panel	347.24			
Panel	1,089.37			
Panel	208.50			
Panel	210.50	24 770/		
Panel	1,064.95	24.77%		
Panel	817.35	25.34%		
Panel	280.67			
Panel	395.24			
Panel	448.90			
Panel	529.40 448.79			
Panel Panel	448.79 540.65			
Panel	789.37			
Panel	443.69			
Panel	926.50			
Panel	422.05			
Panel	897.00			
Panel	89.63			
Panel	1,025.00			
Panel	643.50			
Panel	1,223.37			
Panel	948.92			
Panel	381.51			
Panel	561.90			
Panel	450.90			
Panel	315.20			
Panel	634.56			
Panel	594.90			-
Panel	562.95			
Panel	636.90			
Panel	646.94	20.50%		
Panel	473.62			
Panel	997.51			
Panel	594.90			
Panel	754.79			
Panel Panel	195.16 415.38	13.00%		
Panel	247.40	15.00%		
Panel	477.00			
Panel	299.20			
Shingle	255.20			
Panel	449.55			
Panel	360.00	15.60%		
Panel	757.31	/0		•
Panel	696.32	19.03%		
Panel	897.80			
Panel	358.00			
Panel	396.15			
Panel	532.86	14.96%		
Panel	506.90	15.72%		



Panel	981.29		
Panel	270.08		
Panel	431.40		
Panel	350.00		
Panel	467.48		
	Case Count	64	

cuse count	04
Avg Size	556.68
Avg %	17.63%
Over 1,000	4
Fronts	17
Sides	2

Panel	387.60	14.65%
Panel	739.30	
Panel	525.00	
Panel	477.92	
Panel	249.35	
Panel	462.29	
Panel	510.96	
Panel	887.65	
Panel	503.93	11.14%
Panel	401.23	27.22%
Panel	317.10	
Panel	987.60	
Panel	477.92	
Panel	1,150.00	42.00%
Panel	594.90	
Panel	1,365.90	
Panel	380.48	9.00%
Panel	372.59	23.48%
Panel	530.24	
Panel	735.00	
Panel	749.83	13.25%
Panel	836.50	
Panel	510.96	23.04%
Panel	431.30	
Panel	509.86	
Panel	654.75	26.61%
Panel	533.78	
Panel	929.30	
Panel	992.68	
Panel	792.30	
Panel	985.44	18.96%
Panel	354.45	
Panel	372.57	9.14%
Panel	987.94	29.62%
Panel	591.80	
Panel	546.35	13.81%
Panel	987.94	29.62%
Panel	609.56	
Panel	451.00	17.00%
Panel	981.93	
Panel	1,336.88	
Panel	946.79	15.00%
Panel	328.02	
Panel	745.01	27.00%
Panel	991.50	
Panel	996.32	24.83%
Panel	316.00	
Panel	196.63	
Panel	963.34	
Panel	327.98	
Panel	798.60	
Panel	438.00	18.00%
Panel	860.56	
Panel	1,372.86	
Panel	906.20	18.00%
Panel	736.77	29.47%
Panel	736.75	26.36%
Panel	531.90	12.00%
Panel	366.00	
Panel	497.00	15 000/
Panel	595.30	15.00%

Panel	538.81		
Panel	585.00	22.42%	
Panel	468.29	16.19%	
Panel	528.02	16.19%	
	Case Count	124	
	Avg Size	665.78	
	Avg %	20.77%	
	Over 1,000	10	
	Fronts	34	
	Sides	10	

CITY OF ROCKWALL

ORDINANCE NO. 23-XX

AN ORDINANCE OF THE CITY COUNCIL OF THE CITY OF ROCKWALL, TEXAS, AMENDING THE UNIFIED DEVELOPMENT CODE [ORDINANCE NO. 20-02] OF THE CITY OF ROCKWALL, AS HERETOFORE AMENDED, BY AMENDING SUBSECTION 02.03(K)(7), SOLAR ENERGY COLLECTOR PANELS AND SYSTEMS, OF ARTICLE 04, PERMISSIBLE USES, AS DEPCITED IN EXHIBIT 'A' OF THIS ORDINANCE; PROVIDING FOR A PENALTY OF FINE NOT TO EXCEED THE SUM OF TWO THOUSAND DOLLARS (\$2,000.00) FOR EACH OFFENSE; PROVIDING FOR A SEVERABILITY CLAUSE; PROVIDING FOR A REPEALER CLAUSE; PROVIDING FOR AN EFFECTIVE DATE.

WHEREAS, an amendment to the City of Rockwall's Unified Development Code [Ordinance No. 20-02] has been initiated by the City Council of the City of Rockwall to amend Subsection 02.03(K)(7), Solar Energy Collector Panels and Systems, of Article 04, Permissible Uses, of the Unified Development Code [Ordinance No. 20-02]; and,

WHEREAS, the Planning and Zoning Commission of the City of Rockwall and the governing body of the City of Rockwall in compliance with the laws of the State of Texas and the ordinances of the City of Rockwall have given the requisite notices by publication and otherwise, and have held public hearings and afforded a full and fair hearing to all property owners generally and to all persons interested in and situated in the city's corporate boundaries, and the governing body in the exercise of its legislative discretion, has concluded that the Unified Development Code [Ordinance No. 20-02] should be amended as follows:

NOW, THEREFORE, BE IT ORDAINED BY THE CITY COUNCIL OF THE CITY OF ROCKWALL, TEXAS:

SECTION 1. That Subsection 02.03(K)(7), *Solar Energy Collector Panels and Systems*, of Article 04, *Permissible Uses*, of the Unified Development Code [*Ordinance No. 20-02*] of the City of Rockwall, as heretofore amended, be and the same is hereby amended as specifically described in *Exhibit 'A'* of this ordinance;

SECTION 2. That any person, firm, or corporation violating any of the provisions of this ordinance shall be deemed guilty of a misdemeanor and upon conviction shall be punished by a penalty of fine not to exceed the sum of *Two Thousand Dollars (\$2,000.00)* for each offense and each and every day such offense shall continue shall be deemed to constitute a separate offense;

SECTION 3. That if any section, paragraph, or provision of this ordinance or the application of that section, paragraph, or provision to any person, firm, corporation or situation is for any reason judged invalid, the adjudication shall not affect any other section, paragraph, or provision of this ordinance or the application of any other section, paragraph or provision to any other person, firm, corporation or situation, nor shall adjudication affect any other section, paragraph, or provision of the Unified Development Code [*Ordinance No. 20-02*], and the City Council declares that it would have adopted the valid portions and applications of the ordinance without the invalid parts and to this end the provisions for this ordinance are declared to be severable;

SECTION 4. That this ordinance shall take effect immediately from and after its passage.

PASSED AND APPROVED BY THE CITY COUNCIL OF THE CITY OF ROCKWALL, TEXAS, THIS THE 6TH DAY OF FEBRUARY, 2023.

	Kevin Fowler, <i>Mayor</i>
ATTEST:	
Kristy Teague, City Secretary	
APPROVED AS TO FORM:	
Frank J. Garza, <i>City Attorney</i>	
1 st Reading: <u>January 17, 2023</u>	
2 nd Reading: <u>February 6, 2023</u>	

See Next Page ...

- (7) The antenna will meet all applicable requirements of <u>Subsection 03.06, Antennas</u>.
- (7) Solar Energy Collector Panels and System.
 - (a) Solar energy Energy collector Collector panels Panels installed on a pitched roof shall be of a flat configuration and shall be subject to the following requirements:
 - (1) Solar Energy Collector Panels shall not extend beyond the roofline or eave lines of a roof.
 - (2) Solar Energy Collector Panels shall not exceed more than 45.00% of the total roof area of the primary structure on a residentially zoned or used property.
 - (1)(3) Configuration of Solar Energy Collector Panels on a pitched roof solar energy collector panels shall be a regular quadrangular shape, flat to the roof or integrated with the roof, and aligned with the natural roof edges.
 - (4) The surface of the solar Solar energy Energy collector Collector panel Panel shall not be more than six (6) inches above the surface of the pitched roof.
 - (2)(5) Solar Energy Collector Panels shall not be located on an accessory building or structure of a residentially zoned or used property.
 -) Solar Shingles may be installed on a pitched roof; however, Solar Shingles are subject to the following requirements:
 - (1) Solar Shingles shall be installed on 100.00% of the total roof area -- excluding accent roof materials (e.g. metal roofs over gabled windows, porches, entryways, and etcetera) --, and shall not be installed alongside another roof mounted Solar Energy Collector System.
 - (2) Solar Shingles may be located on the primary structure and accessory buildings of a residentially zoned or used property.
 - (b)(c) Solar energy Energy collector Collector panels Panels installed on a flat roof, whether rack-mounted or flat-mounted, shall be screened from public view, and meet the following requirements:-
 - The height of such screening, at the minimum, shall be the height of the solar Solar energy Energy collector Collector panelPanel.
 - (2) The screening may be by a parapet or screening wall replicating the materials of the building.
 - (c)(d) Reflective flare-glare of solar-Solar energy-Energy collector-Collector panels-Panels shall be minimized by the positioning of the solar-Solar collector-Collector panels Panels or by the use of non-glare glazing.
 - (d)(e) Piping, wiring and other mechanical accessories shall be concealed within a roof mounted solar Solar onorgy Energy collector Collector panelPanel. If some portion of the piping, wiring or other mechanical

accessories cannot be practically concealed then those portions shall be painted so as to blend with the roofing material.

- (e)(f)Ground mounted or pole mounted solar Solar energy Energy collector Collector panels Panels shall be located behind the primary building, and shall be fully screened from public view by a solid screening fence or wall that meets all code requirements of the cityCity of Rockwall.
- (f)(g)The maximum overall height of ground mounted or pole mounted solar-Solar energy-Energy collector-Collector panels Panels shall not exceed 12-eight (8) feet.
- (g) In residential zoning districts, the total coverage area of solar energy collector panels shall not exceed 1,000 SF on a single lot.
- (h) Any solar Solar energy Energy collector Collector panels Panels or systems Systems not meeting these requirements, or any installation of solar Solar energy Energy systems Systems as the principal use on any property, shall require approval of a Specific Use Permit (SUP).

SECTION 03 | OTHER SPECIAL USE STANDARDS

SUBSECTION 03.01: FARM ANIMALS AND HORSES

- (A) <u>Grazing Animals.</u> In the SF-E and SF-1 Districts, grazing animals 500 pounds or greater, including horses and cattle must have a minimum fenced or enclosed area of 40,000 square feet per animal. Grazing animals of less than 500 pounds, including sheep and goats, must have a minimum fenced or enclosed area of 15,000 square feet per animal.
- (B) <u>Other Animals.</u> An SUP is required for other farm animals, including chickens and swine (except for "potbellied pigs" as defined in Section 6-1, <u>Definitions</u>, of Chapter 6, <u>Animals</u>, of the <u>Municipal</u> <u>Code of Ordinances</u>), and for a reduction in the land area required for grazing farm animals. The city shall not grant a SUP for any farm animal unless it is convinced that the presence of such animals will not injure the use and enjoyment of neighboring properties, including the impact of dust, flies and odor.
- (C) <u>General Conditions</u>. Notwithstanding the conditions above,
 - Ground accumulations of manure shall be collected and properly disposed of so as not to create offensive odors, fly breeding, or in any way pose a health hazard or nuisance to humans and animals;
 - (2) Fences or pens, corrals or similar enclosures shall be of sufficient height and strength to properly retain the animal; and
 - (3) In SF-E and SF-1 Districts, no swine or fowl are permitted, except for *potbellied pigs* as defined in <u>Section 6-1</u>, <u>Definitions</u>, of Chapter 6, <u>Animals</u>, of the Municipal Code of Ordinances.
 - (4) In the Agricultural District or on unplatted tracts of land of five acres or more, standards for animals are found in <u>Section 6-1</u>, <u>Definitions</u>, of <u>Chapter 6</u>, <u>Animals</u>, of the <u>Municipal Code of</u> <u>Ordinances</u>.